TEACHER RESOURCE GUIDE HABITATS OF NORTH DAKOTA

By

Gwyn S. Herman, Ph.D. Laverne A. Johnson, M.S.

Published by North Dakota Studies Project

Neil D. Howe, Project Coordinator North Dakota Center for Distance Education Fargo, North Dakota 58105-5036

www.NDstudies.org

Table of Contents

Suggeste About Ha	ed Usesiv abitats of North Dakota vi
	e Authorsvii
Standard	ls and Benchmarksviii
Wetlan	ds
	Wetlands <i>KWL Assessment</i>
	Wetlands <i>Discussion Questions</i>
	Wetlands Wildlife Discussion Questions
	The Importance of Wetlands <i>Discussion Questions</i>
	Wetlands Vocabulary and Definitions
	Wetlands Wildlife Vocabulary and Definitions
	The Importance of Wetlands <i>Vocabulary and Definitions</i> C7
	Wetlands Magic Square Vocabulary
	Wetlands <i>Matching</i>
Prairie	
rianc	Prairie <i>KWL Assessment</i>
	Prairie Discussion Questions
	Prairie Wildlife <i>Discussion Questions</i>
	The Importance of Prairies Discussion Questions
	Prairie Vocabulary and Definitions
	Prairie Wildlife <i>Vocabulary and Definitions</i>
	The Importance of Prairies <i>Vocabulary and Definitions</i>
	Prairie Magic Square Vocabulary
	1 Tairie Mugie Square VocabalaryDI
Badland	ls
	Badlands <i>KWL Assessment</i>
	Badlands Discussion Questions B1
	Badlands Wildlife <i>Discussion Questions</i>
	The Importance of the Badlands <i>Discussion Questions</i>
	Badlands <i>Vocabulary and Definitions</i> C1
	Badlands Wildlife <i>Vocabulary and Definitions</i>
	The Importance of the Badlands <i>Vocabulary and Definitions</i>
	Badlands <i>Magic Square Vocabulary</i>
Woodla	
	Woodlands <i>KWL Assessment</i>
	Woodlands <i>Discussion Questions</i>
	Woodlands Wildlife <i>Discussion Questions</i>
	The Importance of Woodlands <i>Discussion Questions</i>
	Woodlands Vocabulary and DefinitionsC1
	Woodlands Wildlife Vocabulary and Definitions
	The Importance of Woodlands <i>Vocabulary and Definitions</i>
	Woodlands Magic Square VocabularyD1

Riparian Areas

Riparian Areas KWL Assessment	A1
Riparian Areas Discussion Questions	B1
Riparian Areas Wildlife Discussion Questions	B3
The Importance of Riparian Areas Discussion Questions	B6
Riparian Areas Vocabulary and Definitions	C1
Riparian Areas Wildlife Vocabulary and Definitions	C5
The Importance of Riparian Areas Vocabulary and Definitions	C9
Riparian Areas Magic Square Vocabulary	D1

Assessments

Maps
Venn Diagrams
T-Chart
Forb, Tree, or Shrub (Draw and Color)
Argument Chart
Compare and Contrast Diagram
Carnivore, Herbivore, Omnivore Chart
Three-Column Notes: Plants or Wildlife
Wildlife Vocabulary Sheet
Rubrics (Cooperative Group, Poster Board, Board Game)
Formal Debate Guidelines
Children's Literature Checklist

Activities

General Activities	1
Wetlands Activities	7
Prairie Activities	9
Badlands Activities	10
Woodlands Activities	
Riparian Areas Activities	14

Resources

Answers

Answers to the Comprehension and Critical Thinking questions from each of the student texts are included. Answers for the discussion, vocabulary, and magic square activities from this **Teacher Resource Guide** are also included.

Suggested Uses

Purpose

The purpose of these units is to gain an understanding of the North Dakota habitats by including a variety of instructional strategies and assessments that may be incorporated into other areas of study (i.e., language arts, reading, math, science, social studies, art, music, and physical education).

Permission to reproduce the activities and assessments found in this **Teacher Resource Guide** is granted to all North Dakota public and private schools. Teachers are encouraged to use these activities and assessments as learning tools to promote the teaching of the *Habitats of North Dakota*.

Reproduction of the activities and assessments, however, is limited to North Dakota classroom use. Resale or use of the materials outside the classroom is prohibited.

Activities

This **Teacher Resource Guide** is intended to be used in combination with the **Student Texts** for each of North Dakota's five habitats. Specific activities are listed for each of the habitats; however, the *General Activities* section includes activities that may be used when studying any of North Dakota's habitats.

To meet the diverse needs of all students, two types of questions are included in the **Student Text** (Comprehension and Critical Thinking) and one type in the **Teacher Resource Guide** (Discussion). These questions may be used for oral or written review after a section is read or for assessment purposes throughout the unit of study. The classroom teacher may decide not to use all the questions since a wide variety of additional activities and assessments is included in the **Teacher Resource Guide**.

The three-hole punched pages may be placed in a binder, and your own individualized activities for each unit may be added.

Assessments

A variety of assessments is included in this unit. A suggested assessment tool that may be used with a certain activity will be indicated in parentheses. Please refer to the Assessments section to learn more.

Answer Key

The answer key for each habitats unit is divided into two sections. The first section includes answers to the Comprehension/Critical Thinking activities from the **Student Text**.

The second section includes answers to the Discussion, Vocabulary, and Magic Square activities in this **Teacher Resource Guide**.

Resources

Specific resources are listed for each of the habitats; however, the *General Resources* section includes resources appropriate for any of North Dakota's habitats.

The resources accompanying these units are intended to provide the classroom teacher with numerous choices when teaching about the *Habitats of North Dakota*. Additional resources, agency contact information, and available publications are just a few areas contained in this section.

A DVD discussing the five habitats of North Dakota is included so that students can view the actual habitat being studied. The DVD has been produced by the Game and Fish Department and features North Dakota students interacting in the natural habitat settings.

The main objective for each classroom teacher is that you will enjoy teaching *Habitats of North Dakota* and make it an exciting and educational adventure for both you and your students! ENJOY!

About Habitats of North Dakota

Distribution of these **Habitats of North Dakota** units is made possible by the North Dakota Game and Fish Department in collaboration with the North Dakota Center for Distance Education.

The information presented in **Habitats of North Dakota** seeks to promote teaching and learning about the wildlife and conservation topics of North Dakota. Five separate units have been developed to discuss the habitats. They are *Wetlands*, *Prairie*, *Badlands*, *Woodlands*, and *Riparian Areas*.

The **Habitats of North Dakota** units have been produced, published, and distributed by the North Dakota Center for Distance Education.

The **Habitats of North Dakota** units are made possible through the efforts of a dedicated team of individuals at the North Dakota Game and Fish Department and the North Dakota Center for Distance Education.

Chris Grondahl Wildlife Biologist North Dakota Game and Fish Department

> **Gwyn Herman** Author North Dakota Studies Project

> **Neil Howe** Project Coordinator North Dakota Studies Project

> **Laverne Johnson** Author North Dakota Studies Project

Jeff Long Educational Coordinator North Dakota Game and Fish Department

Jon Skaare Director North Dakota Center for Distance Education

Terry Steinwand Director North Dakota Game and Fish Department

> **Cassie Theurer** Graphic Artist North Dakota Studies Project

About the Authors

Dr. Gwyn Herman and Ms. Laverne Johnson were born and raised in rural North Dakota, and both have a deep love for their home state. They are educators who have over 60 years of combined teaching experience at all grade levels, including the teaching of *North Dakota Studies* to both fourth and eighth grade students.

Dr. Herman earned her bachelor of science degree from Dickinson State University, her master of science degree from Minot State University, and her doctor of philosophy degree from the University of North Dakota. She taught for 10 years at the secondary level and 16 years at the fourth grade level. Since 2000, Dr. Herman has been teaching education courses and coordinating the Elementary Education program at the University of Mary in Bismarck.

Ms. Johnson received her bachelor of science and master of science degrees from Minot State University. Her experience includes 23 years as an elementary and middle school teacher in grades ranging from kindergarten through eighth grade, and 10 years as a speech/language pathologist in grades nine through twelve. She is currently an adjunct professor at the University of Mary where she supervises pre-service and student teachers.

Welcome to the study of *Habitats of North Dakota*! The purpose of this **Teacher Resource Guide** is to assist you in teaching about wetlands, prairie, Badlands, woodlands, and riparian areas of North Dakota. It is intended to be interdisciplinary and to act as a guide to supplement your own activities.

Because of the vast number of instructional materials available, it is possible to include only a sampling of the activities that might take into consideration the diversity and learning styles of your students. We hope this **Teacher Resource Guide** supplements your own strategies and activities as you teach about the habitats of North Dakota.



Gwyn Herman (left) and Laverne Johnson (right).

Standards and Benchmarks

Standard 1: Students understand the unifying concepts and processes of science.

- **4.1.1:** Explain changes in the real world using a model.
- **5.1.2:** Explain how changes alter the balance within a system.
- **6.1.2:** Identify systems that are composed of subsystems.
- **6.1.3:** Explain the connection between cause and effect in a system.

Standard 2: Science Inquiry

- **3.2.3:** Record observations based on simple investigations.
- **4.2.2:** Conduct simple investigations to answer questions based on observations.
- **5.2.2:** Formulate an explanation supported by data.
- **6.2.2:** Select alternative methods of scientific investigations to address different kinds of questions.

Standard 4: Students understand the basic concepts and principles of life science.

- **3.4.3:** Identify the needs of living things.
- **4.4.2:** Identify adaptations that help plants and animals survive and grow in their environment.
- **4.4.4:** Identify ways that an organism's pattern of behavior is related to the nature of the organism's environment.
- **5.4.3:** Identify the producers, consumers, and decomposers in a food web.

Standard 7: Students understand relations between science, social, and environmental issues.

- **4.7.1:** Identify consequences of natural and human-induced environmental changes.
- **6.7.1:** Explain how natural hazards affect populations, resources, and the environment.

Wetlands

Objectives

As a result of the experiences in this unit on the Wetlands of North Dakota, each student will be able to:

- Define the ecosystem of wetlands and demonstrate knowledge of its four major types;
- Identify, describe, and discuss the importance of wildlife and plants found in wetlands;
- Compare and contrast the three major natural regions of North Dakota in relation to the types of wetlands found in each;
- Understand the impact and importance of natural flood control and water quality in relation to wetlands;
- Demonstrate knowledge of the hydrologic cycle and how groundwater is recharged through wetlands;
- ▶ Validate the outdoor recreation and aesthetic value of wetlands;
- Scrutinize both the positive and negative impact of wetlands in North Dakota; and
- Understand the importance of wetlands to North Dakota and how each individual can play a part in the preservation of wetlands.

Wetlands

KWL—Use this activity prior to beginning your unit of study to determine the prior knowledge of your students.

K	W	L
What I Know	What I <i>Want</i> to Know	What I Have <i>Learned</i>

NAME	
T AT TIATT	

Wetlands Discussion Questions

- 1. Explain how the Wisconsinan glacier changed the landscape of North Dakota.
- 2. Describe the Prairie Pothole Region. What does it include?

- 3. Why is the southwestern part of North Dakota not part of the Prairie Pothole Region?
- 4. Explain the differences between the four major types of wetlands.

5. Explain why broods need wetlands.

- 6. Explain the difference between fens and bogs.
- 7. Explain how the Red River Valley was formed.
- 8. Explain what oxbow lakes are. In which region of the state are they commonly found?

- 9. Describe the Missouri Coteau.
- 10. Explain why the Badlands do not contain the types of wetlands found in other parts of the state.

Wetlands Wildlife Discussion Questions

- 1. Why are wetlands sometimes called "nurseries of life"?
- 2. Explain what invertebrates are and why they are essential members of the food chain.

3. What are waterfowl?

4. Explain the difference between dabbling ducks and diving ducks.

5. Describe mergansers.

6. Describe differences between ducks and geese.

- 7. Describe swans.
- 8. Explain why pelicans are not classified as waterfowl.
- 9. How do cranes and herons fly differently?
- 10. What are shore birds?
- 11. Describe plovers.
- 12. What is the Endangered Species Act?
- 13. What are amphibians?

14. Why are aquatic insects so important?

- 15. Explain why muskrats sometimes eat their homes.
- 16. Describe the northern pike.

17. Describe the walleye.

- 18. Describe the yellow perch.
- 19. What is a food chain?

The Importance of Wetlands Discussion Questions

- 1. Why have the wetlands of North Dakota been called a "national treasure"?
- 2. Explain how wetlands help control floods.

- 3. Explain how wetlands help improve water quality.
- 4. What is erosion? Sedimentation? Nutrification?

5. Explain the difference between surface water and groundwater.

6. Describe the water cycle.

- 7. Explain how wetlands can create more precipitation.
- 8. Describe some public uses for wetlands.

- 9. Explain what has happened to North Dakota wetlands over the past century.
- 10. Explain why protecting wetland ecosystems is necessary.
- 11. Explain the significance of wetlands.

Wetlands Vocabulary and Definitions

Match each definition with a word from the list. These boxes may be used as game cards or for other methods of review.

- \square aquatic \square bog
- \Box brood
- \Box cattails
- □ fen
- □ glacier
- \square habitat
- □ marsh

- □ Missouri Coteau
- □ permanent wetlands
- \Box potholes
- Prairie Pothole Region
- □ rushes
- □ saline
- \Box seasonal wetlands

- □ sedges
- □ semi-permanent
 - wetlands
- \Box temporary
 - wetlands
- \Box wetland
- □ Wisconsinan glacier

1. 2. Gigantic mass of ice Basin, or low area of Berrade MUZ V L L L L land, that holds water thousands of feet thick 3. 4. Last glacier that moved over Low spots in the ground **Nubread** North Dakota; covered all of where water collects North Dakota except for the southwest corner

NAME_

Wetlands Vocabulary and Definitions



NAME

Wetlands Vocabulary and Definitions

13. Area of low, soggy land containing grass-like vegetation

Bub-rabo

Sep-lazon

Berrrade

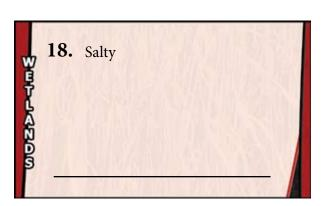
Sep-14200

14. Baby birds hatched together

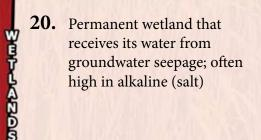
15. Basins that generally hold water all year, except during very dry years; consist of three vegetation zones

16. Tall marsh plants with seeds embedded in the thick, brown tops of the plant

17. Basins that hold water all year long; consist of four zones

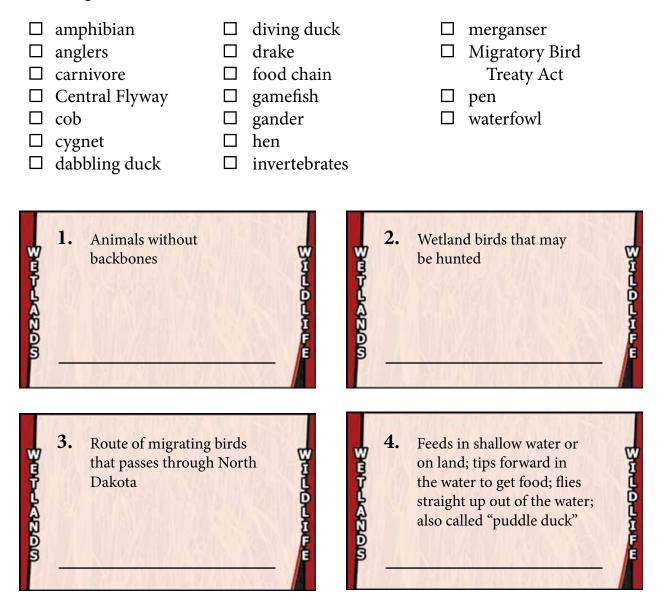


19. Eastern part of Missouri Plateau; contains more semi-permanent wetlands than any other area of the state



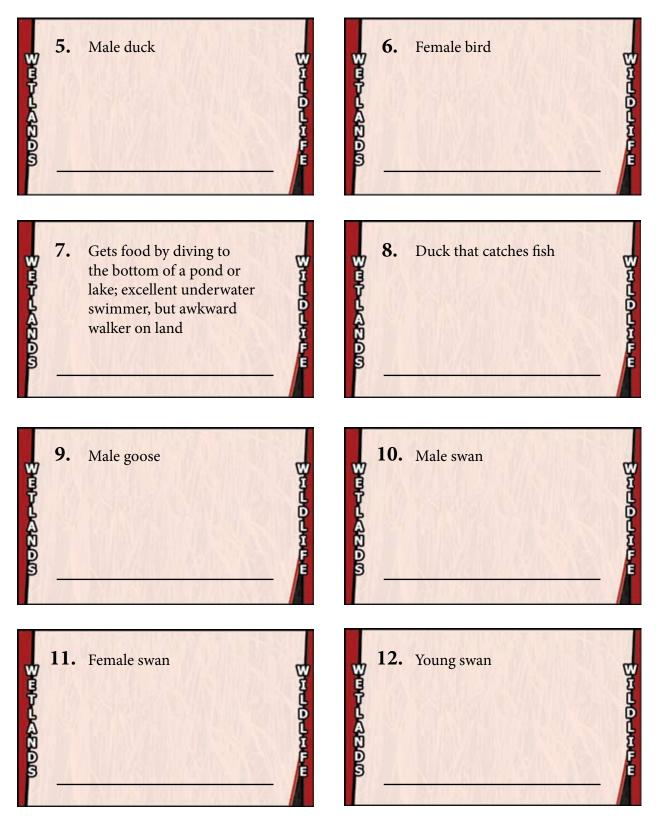
Wetlands Wildlife Vocabulary and Definitions

Match each definition with a word from the list. These boxes may be used as game cards or for other methods of review.



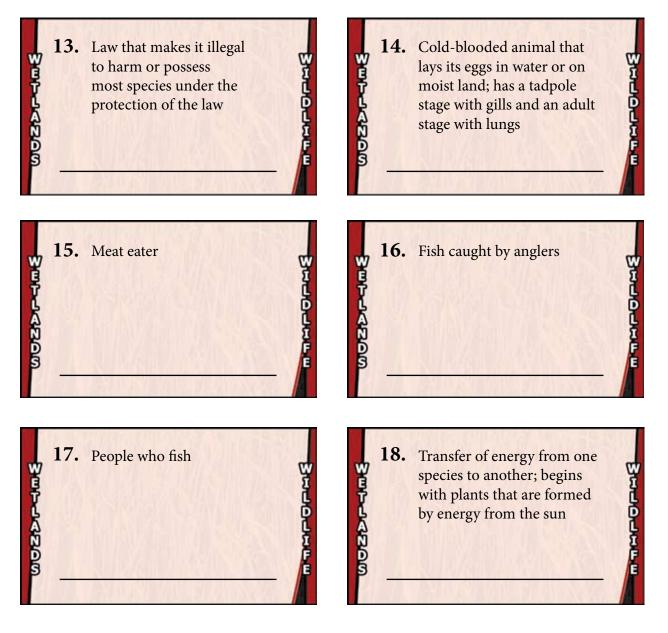
NAME

Wetlands Wildlife Vocabulary and Definitions



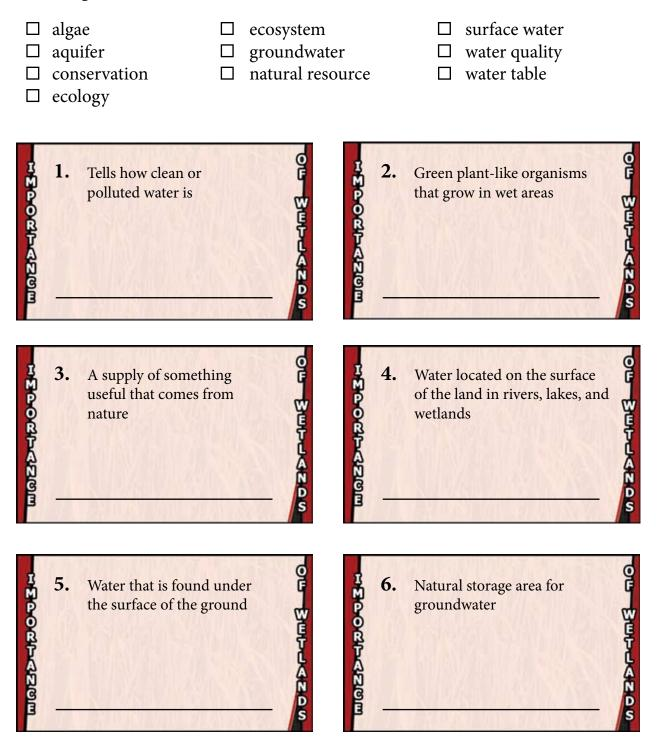
NAME

Wetlands Wildlife Vocabulary and Definitions



The Importance of Wetlands Vocabulary and Definitions

Match each definition with a word from the list. These boxes may be used as game cards or for other methods of review.



The Importance of Wetlands Vocabulary and Definitions

OF Setucians OF **m@ZP412003**44 7. 8. Top of an aquifer; water is The study of the interactions obtained by drilling wells that living things have with WETLAZOS into this other living things and with their environment OF SETIAZON OF SELECTON 9. **10.** Preserving natural An area that contains resources by careful use organisms (living things) interacting with one another and management of the and with their non-living resources environment

Wetlands Magic Square Vocabulary

Select the best answer for each of the Wetlands terms from the numbered definitions (on page D2). Place the number in the proper space in the Magic Square Box below. If the total of the numbers is the same across and down, you have found the magic number!

- A. waterfowl
- G. temporary wetlandsH. water table
- B. habitatC. potholes
- D. marsh
- I. wetland J. Central Flyway
- E. cattails
- F. aquifer
- K. semi-permanent wetlands
- L. Missouri Coteau
- M. seasonal wetlands
- N. permanent wetlands
- O. Prairie Pothole Region
- P. conservation

C	A	М	K
E	Н	D	N
F	J	G	B
L	I	P	0

Magic Number = _____

- 1. An area of land about 300,000 square miles that was carved by the Wisconsinan glacier and which covers large parts of Alberta, Saskatchewan, Manitoba, North Dakota, South Dakota, Minnesota, and Iowa, and it is known for its rolling hills and millions of potholes.
- 2. Migratory birds that may be hunted.
- 3. Depressions that usually contain water from the time of snowmelt until the middle of July and consist of two vegetation zones.
- 4. An area of land located in the eastern part of the Missouri Plateau, was formed by the melting Wisconsinan glacier, and contains more semi-permanent wetlands than any other area of the state.
- 5. Tall marsh plants with seeds embedded in the thick, brown tops of the plant.
- 6. Shallow depressions that hold water from melting snow or heavy rain and usually dry out in early June.
- 7. Route of migrating birds that passes through North Dakota.
- 8. Basins that hold water all year long and consist of four zones.
- 9. Natural underground storage area for water.
- 10. Area of low, soggy land containing grass-like vegetation.
- 11. Top of an aquifer where water is obtained by drilling wells.
- 12. Environment that provides the food, water, shelter, and space for wildlife to make their homes.
- 13. Basins that generally hold water all year, except during very dry years.
- 14. Basin, or low area of land, that holds water.
- 15. Preserving natural resources by careful use and management of the resources.
- 16. Low spots in the ground where water collects.

Wetlands Matching

Write the letter of the term from Column B that matches the definition in Column A. (Each letter will be used only once.)

	Column A		Column B
 1.	Water that is found under the surface of the ground	А.	algae
 2.	These look like grasses, except they have solid stems.	B.	aquatic
 3.	A term that means "salty"	C.	bog
 4.	Water that is located on the surface of the land in the form of rivers, lakes, and wetlands	D.	brood
 5.	Fish caught by anglers	Е.	ecology
 6.	Plants with hollow stems that may have a sponge-like center	F.	ecosystem
 7.	An area that contains organisms (living	G.	fen
	things) interacting with one another and with their non-living environment	H.	food chain
 8.	Low spots in the ground where water collects	I.	gamefish
 9.	A green, plant-like organism that grows in wet areas	J.	groundwater
 10.	A permanent wetland that receives its water from groundwater seepage and that is often high in alkaline	K.	rushes
 11.	A permanent wetland that contains a lot of	L.	saline
	peat, or dead plant material, and receives its water from groundwater seepage	М.	sedges
 12.	The study of the interactions that living things have with other living things and their	N.	potholes
	environment	О.	surface water
 13.	A transfer of energy from one species to another		
 14.	Group of young birds from the same nest		
 15.	A term that refers to "water"		

Prairie

Objectives

As a result of the experiences in this unit on the Prairie of North Dakota, each student will be able to:

- Define the ecosystem of prairies and demonstrate knowledge of the types of grasses found on them;
- Identify, describe, and discuss the importance of wildlife and forbs found on prairies;
- Compare and contrast the three major natural regions of North Dakota in relation to the types of grasses found in each;
- Understand the impact and importance of natural flood control and water quality in relation to prairies;
- ▶ Investigate and examine the threats to prairies; and
- Understand the importance of prairies and how to preserve them for present and future use.

HABITATS OF NORTH DAKOTA

Prairie

KWL—Use this activity prior to beginning your unit of study to determine the prior knowledge of your students.

K	W	L
What I Know	What I <i>Want</i> to Know	What I Have <i>Learned</i>

Prairie Discussion Questions

1. How was the North Dakota prairie created?

2. Explain how the meaning of the word "prairie" changed from the original French meaning.

- 3. Why did grasslands rather than forests develop in North Dakota?
- 4. Explain why grazing animals were important for maintaining healthy grasslands.

5. Explain the difference between sod-forming grasses and bunch grasses.

6. Explain why the soil of the Red River Valley became more and more fertile.

7. Describe western wheatgrass.

8. Explain why mixed-grass prairies did not suffer the almost total destruction that tallgrass prairies suffered.

9. Describe the Little Missouri National Grassland.

10. Describe the metamorphosis of a butterfly.

NAME_____

Prairie Wildlife Discussion Questions

1. Describe the bison.

- 2. Explain what happened to the bison.
- 3. Name and describe some mammal predators of the prairie.

4. Explain how pocket gophers got their name.

5. Name and describe the three types of ground squirrels found in North Dakota.

- 6. Explain how the pocket gopher keeps from getting dirt in its mouth while digging.
- 7. Describe a winter adaptation of both the jackrabbit and the weasel.
- 8. Explain the differences between rabbits and hares.

- 9. Explain how voles are different from mice.
- 10. Explain the differences between reptiles and amphibians.

- 11. Describe the metamorphosis of an amphibian.
- 12. Name and describe the lizard found on the North Dakota prairie.
- 13. Explain why the population of greater prairie chickens has dropped so drastically.

14. Describe the difference between the way native sharp-tailed grouse and non-native ring-necked pheasants respond to a snowstorm.

15. Describe the mating dance of the greater prairie chicken.

16. Name and describe some prairie songbirds.

- 17. Explain how raptors help maintain the balance of nature.
- 18. Describe the American kestrel.

The Importance of Prairies Discussion Questions

- 1. How do prairies help prevent air pollution?
- 2. Explain how prairies help prevent soil erosion.
- 3. Explain how prairies help keep lakes and other wetlands clean.
- 4. Explain how bio-accumulation affects raptors and other wildlife high on the food chain.
- 5. Contrast the North Dakota prairie before the late 1800s with the North Dakota prairies of today.

6. Describe the drought period of the 1930s.

7. Explain why native prairie is still being converted to cropland today.

8. Describe the effects of overgrazing.

9. Explain how CRP helps wildlife.

10. Explain why prairies are such valuable resources.

Prairie Vocabulary and Definitions

Match each definition with a word from the list. These boxes may be used as game cards or for other methods of review.

- bonanza farms
- □ bunch grasses
- □ chrysalis
- □ ecosystem
- \Box elevation
- □ forage

1.

DRADREE

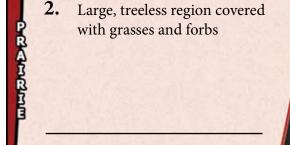
 \Box forbs


- □ habitat
- □ humus
- □ metamorphosis
- □ mixed-grass prairie
- □ native
- □ pollen
- □ pollination

- 🗆 prairie
- \Box sod
- □ sod-forming
 - grasses
- \Box tallgrass prairie
- \Box western wheat grass
- □ Wisconsinan glacier

Last glacier that moved over North Dakota; covered all of North Dakota except for the southwest corner

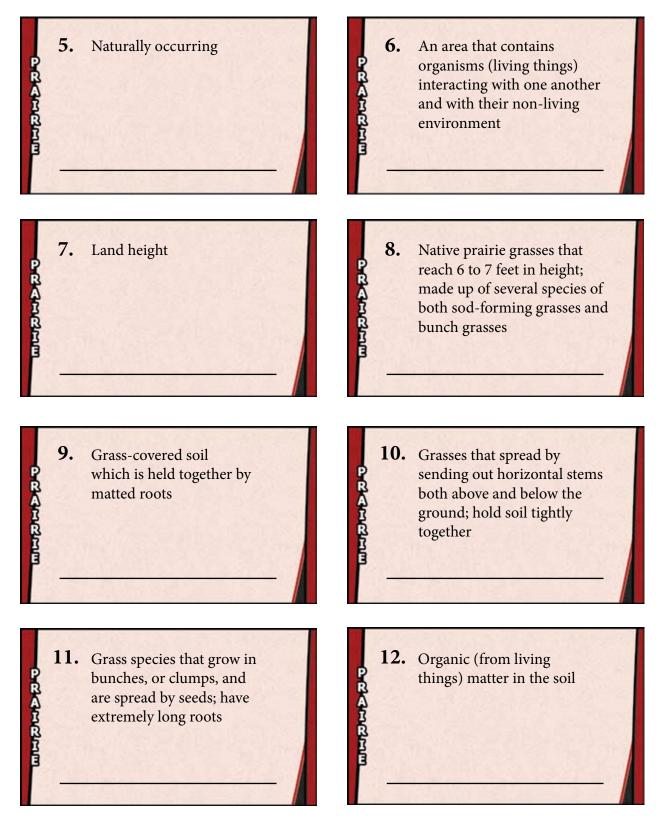
3. A powder produced by certain plants and must be carried from plant to plant in order for the plant to reproduce





Process of pollen being carried from one flower to another; carried out when pollen sticks to the legs of bees and other insects NAME

Prairie Vocabulary and Definitions



Prairie Vocabulary and Definitions

13. Environment that provides the food, water, shelter, and space for wildlife to make their homes

DRADREE

14. Gigantic wheat farms in eastern North Dakota begun in the 1870s; ranged in size from 3,000 acres to over 75,000 acres

15. Combination of tallgrass and shortgrass species

16. Tough, native grass that once covered almost all of North Dakota; official state grass of North Dakota

17. Grass and other plants that grazing animals eat

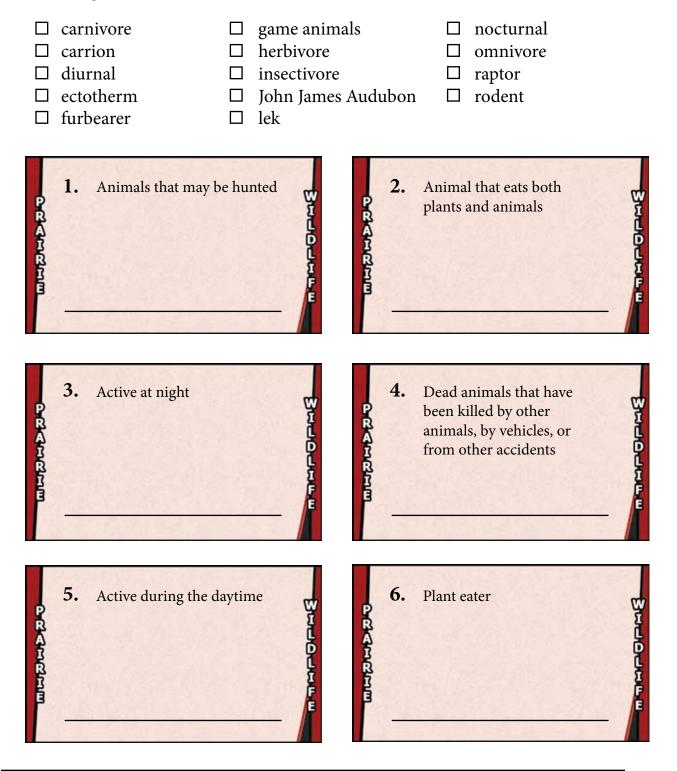
18. Native prairie wildflowers with deep roots

19. Cocoon, or protective case, that holds an insect as it is transforming from the larva stage to the adult stage

20. Process of changing from the larva stage to the adult stage; amphibians and some insects such as butterflies go through this process

Prairie Wildlife Vocabulary and Definitions

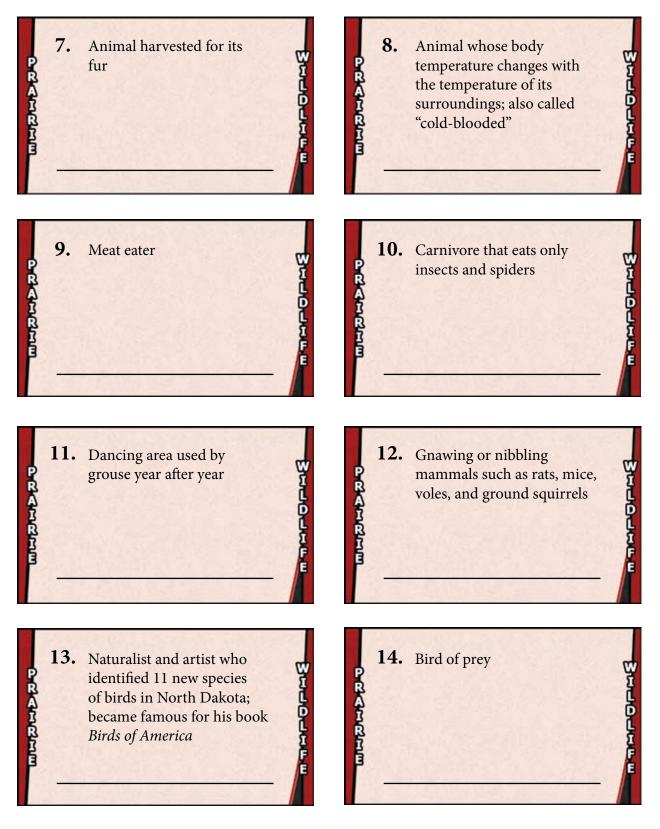
Match each definition with a word from the list. These boxes may be used as game cards or for other methods of review.



HABITATS OF NORTH DAKOTA—PRAIRIE

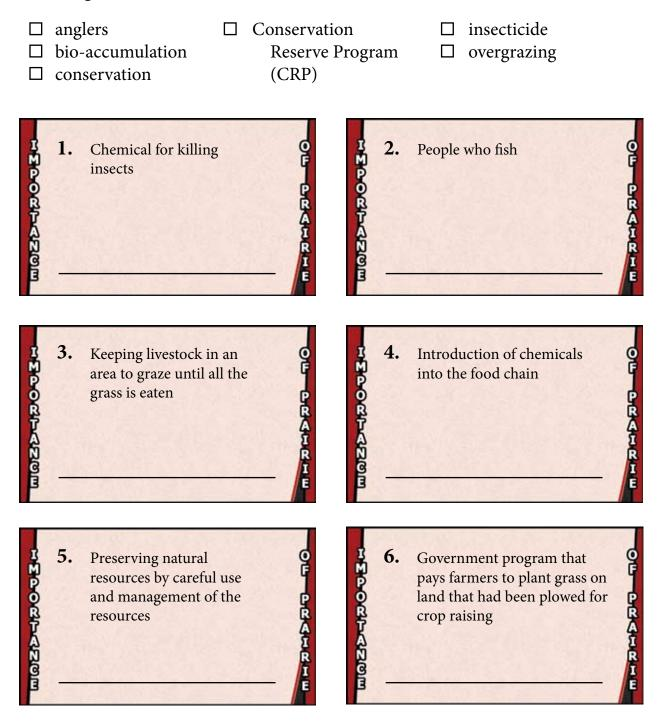
NAME

Prairie Wildlife Vocabulary and Definitions



The Importance of Prairies Vocabulary and Definitions

Match each definition with a word from the list. These boxes may be used as game cards or for other methods of review.



HABITATS OF NORTH DAKOTA—PRAIRIE

Prairie Magic Square Vocabulary

Select the best answer for each of the Prairie terms from the numbered definitions (on page D2). Place the number in the proper space in the Magic Square Box below. If the total of the numbers are the same across and down, you have found the magic number!

- A. prairie
- G. metamorphosis B. tallgrass prairie
- C. bio-accumulation
- D. herbivore
- E. diurnal
- F. overgrazing
- H. mixed-grass prairie
- I. forbs
- J. omnivore
- K. sod-forming grasses
- L. carnivore
- M. bunch grasses
- N. nocturnal
- O. western wheatgrass
- P. insectivore

Р	E	L	Μ
A	C	I	N
G	B	К	F
н	0	D	J

Magic Number = _____

NOTE: TO MAKE THIS PUZZLE WORK, NUMBERS 1 AND 14 ARE NOT USED.

- 2. Carnivore that eats only insects and spiders.
- 3. Keeping livestock in an area to graze until all the grass is eaten.
- 4. An animal that eats only plants.
- 5. Introduction of chemicals into the food chain.
- 6. Grasses that spread out horizontal stems both above and below the surface of the ground.
- 7. Animals that are active during the daytime.
- 8. A large, treeless region covered with grasses and forbs.
- 9. Animals that eat both plants and animals.
- 10. Tough, native grass that once covered almost all of North Dakota and is the official state grass of North Dakota.
- 11. Native prairie wildflowers with deep roots.
- 12. Grasses that grow in bunches, or clumps, and are spread by seeds plus have extremely long underground roots.
- 13. The process of changing from the larva stage to the adult stage.
- 15. Animals that are active at night.
- 16. A combination of tallgrass and shortgrass species.
- 17. Native prairie grasses that reach 6 to 7 feet in height.
- 18. Animals that are meat eaters.

Badlands

Objectives

As a result of the experiences in this unit on the Badlands of North Dakota, each student will be able to:

- Recognize and differentiate among the various habitats located in the Badlands;
- Identify, describe, and discuss the variety of wildlife and each of their habitats found in the Badlands;
- Identify, describe, and discuss the variety of plants and shrubs of the Badlands;
- Demonstrate knowledge of the location of the South Unit, the Elkhorn Ranch, and the North Unit of Theodore Roosevelt National Park;
- ▶ Investigate and examine the threats to the Badlands; and
- Understand the importance of the Badlands and how to preserve the habitats found there for present and future use.

NAME	
1 11 11 111	_

Badlands

KWL—Use this activity prior to beginning your unit of study to determine the prior knowledge of your students.

K	W	L
What I Know	What I <i>Want</i> to Know	What I Have <i>Learned</i>

Badlands Discussion Questions

- 1. Describe the size and location of the Badlands.
- 2. Explain how the Badlands were formed.
- 3. Explain how clinker formed.
- 4. Explain why Theodore Roosevelt became interested in conservation.
- 5. Describe the size, location, and division of Theodore Roosevelt National Park.

- 6. Explain why the Badlands was not broken up for farming as the rest of the state was.
- 7. Explain why bunch grasses grow so well in shortgrass prairies.

8. Name and describe two shortgrass species found in the Badlands.

9. Name and describe some shrubs found in the Badlands.

10. Name and describe some Badlands forbs.

Badlands Wildlife Discussion Questions

1. Explain what happened to bighorn sheep in the Badlands and what was done 50 years later.

- 2. Describe the pronghorn.
- 3. Explain why prairie dogs are so important.
- 4. Explain how a porcupine defends itself.
- 5. Describe the courtship display of the cottontail rabbit.
- 6. Name and describe the felines of the Badlands.

7. Name and describe Badlands rodents.

- 8. Explain how voles are different from mice.
- 9. Describe some basic differences between reptiles and amphibians.

10. Name and describe the reptiles found in the Badlands.

11. Name and describe amphibians of the Badlands.

12. Describe sage grouse.

13. Describe the adaptations sharp-tailed grouse have for the North Dakota's climate.

14. Name and describe some Badlands songbirds.

15. How do western kingbird parents teach their young to hunt?

- 16. Explain how raptors help maintain the balance of nature.
- 17. Describe the nests of golden eagles.

18. Explain why the population of burrowing owls dropped significantly.

The Importance of the Badlands Discussion Questions

1. Describe the Maah Daah Hey Trail.

2. Explain how soil erosion can occur.

3. Explain why sagebrush ecosystems are in danger.

4. Describe what happens when new roads are built in the Badlands.

5. Explain what may happen if bighorn sheep are disturbed.

Badlands Vocabulary and Definitions

Match each definition with a word from the list. These boxes may be used as game cards or for other methods of review.

- \Box acre
- □ Badlands
- \Box browsing
- □ bunchgrasses □ butte
- \Box clinker
- \Box coal
- \Box coniferous trees
- □ conservation
- \Box deciduous trees
- \Box erosion

- \Box forage
- \Box forbs □ fossil
- \Box fossil fuels
- \square habitat
- \square hoodoo
- \Box lignite
- \Box national park
- \square native
- □ natural resource
- □ petrified wood

- □ pollen
- □ pollination
- □ sedimentary rocks
- \Box sediments
- \Box shortgrasses
- □ succulent
- \Box the public
- □ vegetation
- □ Wisconsinan glacier
- \Box woody draws

- 1. Area of southwestern North Dakota having colorful, rugged land features; carved by wind and water erosion thousands of years ago
- 2. Flat-topped, very steep hill with flat sides

MURNPODE

4. Last glacier that moved over North Dakota; covered all of North Dakota except for the southwest corner

MORPPOD

3. Tall, thin pillar of rock with a capstone, or flat rock, on top

NAME

Badlands Vocabulary and Definitions

5. Wearing away soil by water or wind

MURNPOD

BAD-JAROW

MORPPODE

6. Plant life

DADPARDW

7. Small pieces of rock and dirt carried by water

8. Rocks formed by particles of sediment pressed together

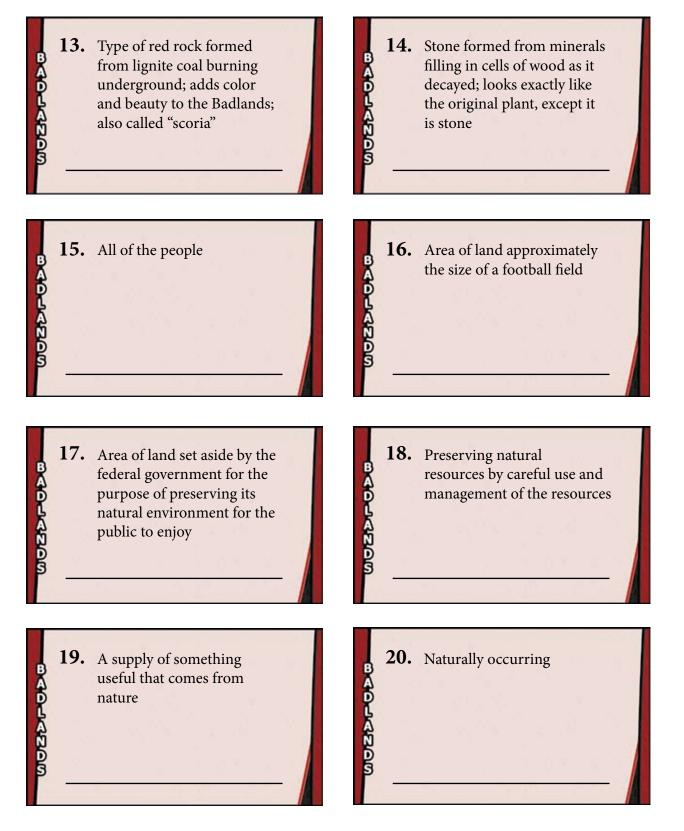
9. Remains of a plant or animal that has been buried in the earth (in rock, soil, ice, etc.); skeleton, bone, shell, tree leaf, or an imprint such as a footprint

10. Formed from the decayed remains of prehistoric (very ancient) plants and animals; petroleum, natural gas, and coal

11. Solid fossil fuel created from land vegetation that had been squeezed by pressure for millions of years

12. A very soft coal found in western North Dakota

Badlands Vocabulary and Definitions



Badlands Vocabulary and Definitions

DEPTOD

21. Environment that provides the food, water, shelter, and space for wildlife to make their homes

BAD-AZOW

MORPPOP

MORPPODE

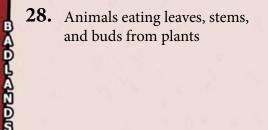
22. Bunchgrasses that may reach a height of only 3 to 7 inches

23. Grass species that grow in bunches, or clumps, and are spread by seeds; have extremely long roots

24. Grass and other plants that grazing animals eat

25. Small woodlands in the Badlands that contain trees and brush; located in low places that can hold enough moisture for large plants **26.** Trees that lose their leaves each fall

27. Trees called "evergreens" because the needles stay green all year long



Badlands Vocabulary and Definitions

29. Native prairie wildflowers with deep roots

DAD-PAROM

040-420m

840-1420**0**

DODUCIDOD

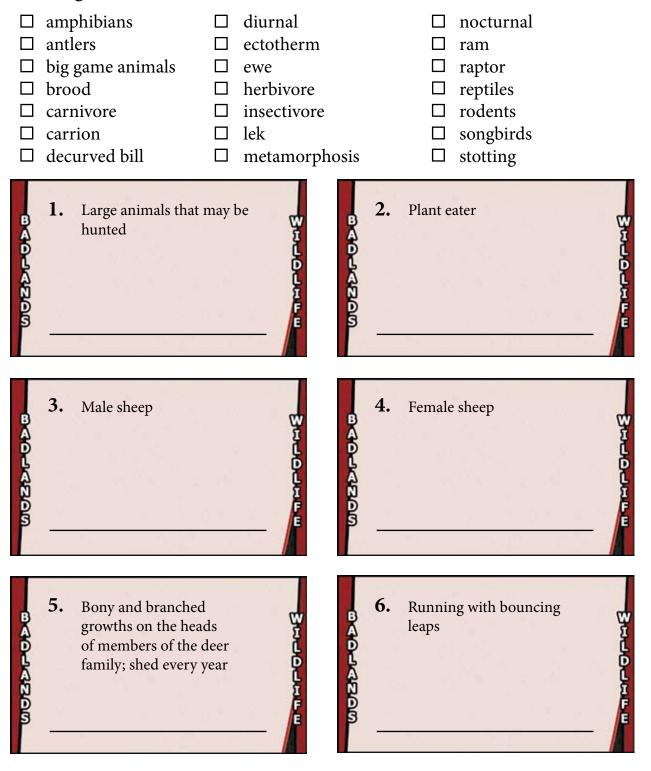
30. A powder produced by certain plants and must be carried from plant to plant in order for the plant to reproduce

31. Process of pollen being carried from one flower to another; carried out when pollen sticks to the legs of bees and other insects

32. A plant that stores water in its pads

Badlands Wildlife Vocabulary and Definitions

Match each definition with a word from the list. These boxes may be used as game cards or for other methods of review.



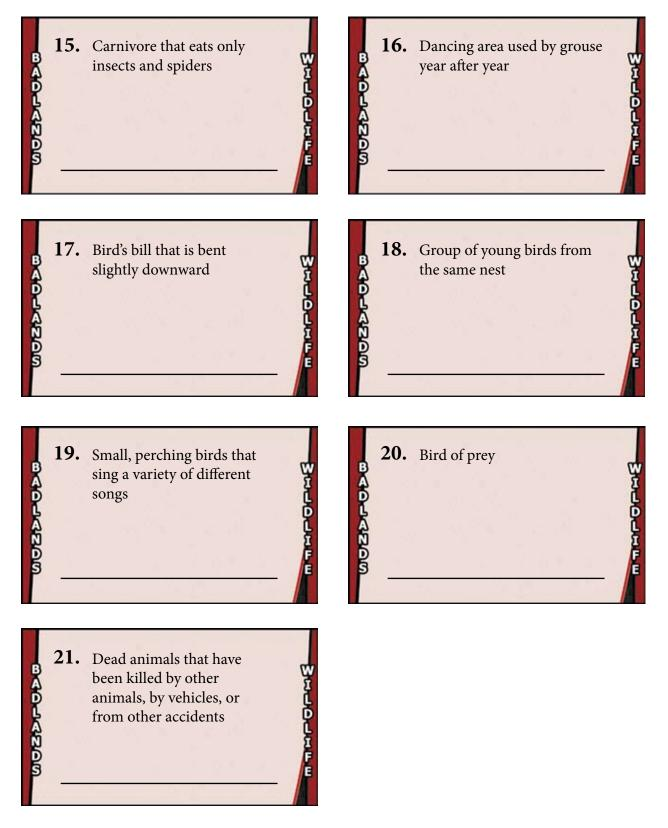
NAME

Badlands Wildlife Vocabulary and Definitions

8. 7. Gnawing or nibbling Meat eater mammals such as rats, mice, voles, and ground squirrels 9. Active at night **10.** Animal whose body SHIDLEF B temperature changes with the temperature of its surroundings; also called "cold-blooded" **12.** Ectotherms with smooth, **11.** Ectotherms with dry, scaly **DODAGEO** Saro-are skin and claws on toes; live moist skin and no claws on their entire lives on land toes; live part of their life in water and part on land **13.** Process of changing from **14.** Active during the daytime **MORPPODE DADTAEDW** Saro Care Saro care the larva stage to the adult stage; amphibians go through this process, changing from tadpole to adult

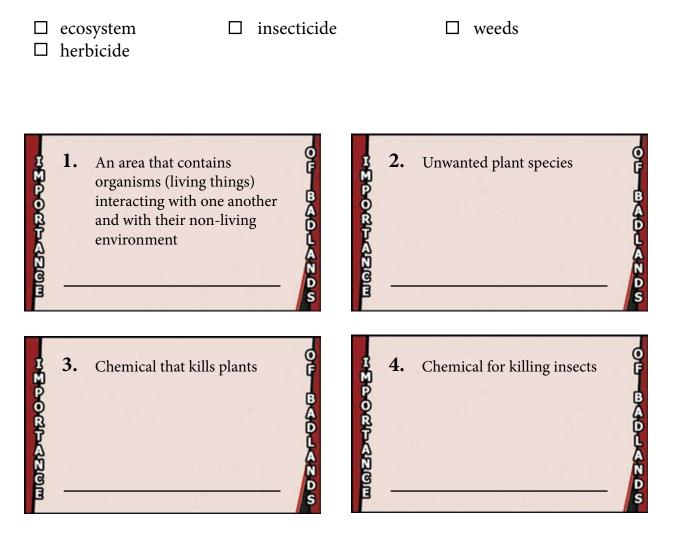
NAME

Badlands Wildlife Vocabulary and Definitions



The Importance of the Badlands Vocabulary and Definitions

Match each definition with a word from the list. These boxes may be used as game cards or for other methods of review.



Badlands Magic Square Vocabulary

Select the best answer for each of the Badlands terms from the numbered definitions (on page D2). Place the number in the proper space in the Magic Square Box below. If the total of the numbers is the same across and down, you have found the magic number!

A. butte

- D. coniferous trees
- G. fossil fuels

- B. clinker
- E. deciduous trees
- H. hoodoo

C. coal

F. fossil

I. petrified wood

E	I	D
F	В	A
н	С	G

Magic Number = _____

NOTE: TO MAKE THIS PUZZLE WORK, NUMBERS 1, 2, 5, 6, AND 13 ARE NOT USED.

- 3. A solid fuel created from land vegetation that had been squeezed by pressure for millions of years.
- 4. A flat-topped, very steep hill with flat sides.
- 7. Trees that lose their leaves each fall.
- 8. Trees that are called "evergreens."
- 9. A tall, thin pillar of rock with a capstone, or flat rock, on top.
- 10. The remains of a plant or animal that has been buried in the earth in rock, soil, ice, etc.
- 11. Stone formed from minerals filling in cells of wood as the wood decays.
- 12. A type of red rock formed from lignite coal burning underground.
- 14. Examples are petroleum, natural gas, and coal and are formed from the decayed remains of prehistoric plants and animals.

Woodlands

Objectives

As a result of the experiences in this unit on the Woodlands of North Dakota, each student will be able to:

- Define a forest ecosystem;
- Identify, describe, and discuss the variety of plants and shrubs found in the woodlands of North Dakota;
- Distinguish between native forests, rural plantings, and community forests found in North Dakota;
- Identify, describe, and discuss the variety of wildlife and each of their habitats found in the woodlands of North Dakota;
- Demonstrate knowledge of the location of North Dakota woodlands, including state forests;
- Investigate and examine the threats of North Dakota woodlands; and
- Understand the importance of woodlands and how to preserve this habitat for present and future use.

NAME	
1 11 11 112	-

Woodlands

KWL—Use this activity prior to beginning your unit of study to determine the prior knowledge of your students.

K	W	L
What I Know	What I <i>Want</i> to Know	What I Have <i>Learned</i>

NAME	
1 11 11 111	

Woodlands Discussion Questions

1. Name and describe the three layers of a forest.

- 2. Explain how the woodland seems to come to life each spring.
- 3. Explain the difference between deciduous and coniferous trees.

4. Explain where North Dakota's lowland deciduous forests are located.

5. Explain why American elm trees did well in North Dakota for so many years and what is happening to them now.

- 6. Explain where North Dakota's upland deciduous forests are located.
- 7. Tell what aspen is sometimes called and explain why.
- 8. Explain why aspen trees replaced the original bur oak trees in the Turtle Mountains.
- 9. Explain how limber pines probably got started in North Dakota.
- 10. What is a windbreak?
- 11. What and where are community forests?
- 12. What do city foresters do, and why were forestry programs begun in many cities?

13. Explain the difference between a tree and a shrub.

14. Name and describe some woodland shrubs.

15. Name and describe the three native vines that grow in North Dakota.

16. Explain the difference between flowering and non-flowering plants.

NAME_____

Woodlands Wildlife Discussion Questions

- 1. Describe the moose.
- 2. Explain why harvesting white-tailed deer is important.
- 3. Explain why black bears almost disappeared from North Dakota.
- 4. What happens to the coat of the snowshoe hare when winter arrives?
- 5. Explain what happens to the quills of porcupettes.
- 6. Name and describe three species of tree squirrels.

7. Explain what many North Dakota bats do during the winter.

- 8. Describe echolocation.
- 9. Explain how gray tree frogs can climb and cling to smooth branches.
- 10. How can an overpopulation of white-tailed deer threaten the ruffed grouse population?
- 11. Describe the wood duck.
- 12. Why is the downy woodpecker one of the most abundant woodpeckers in the state?
- 13. Name and give facts about some woodland songbirds.

14. What are raptors and how do they help maintain the balance of nature?

The Importance of Woodlands Discussion Questions

- 1. Why have trees been called the "Lungs of the Earth"?
- 2. Explain how trees filter the air we breathe.
- 3. Explain how the cost of heating and cooling homes is lowered by trees.
- 4. Explain why woodlands are even more valuable in North Dakota than they are in many other states.

- 5. Explain why it is important to harvest over-mature trees.
- 6. Explain how some butterflies are affected by Dutch elm disease.

7. Explain how bio-accumulation affects raptors and other wildlife high on the food chain.

8. Name and give facts about North Dakota's state forests.

Woodlands Vocabulary and Definitions

Match each definition with a word from the list. These boxes may be used as game cards or for other methods of review.

- \Box acre
- \Box browsing
- □ canopy
- \Box community
- forests \Box coniferous trees
- \Box deciduous trees
- □ decomposers
- □ dominant trees
- □ ecosystem

with grasses and forbs

- □ elevation
- □ erosion
- \Box forbs
- \Box forest

1.

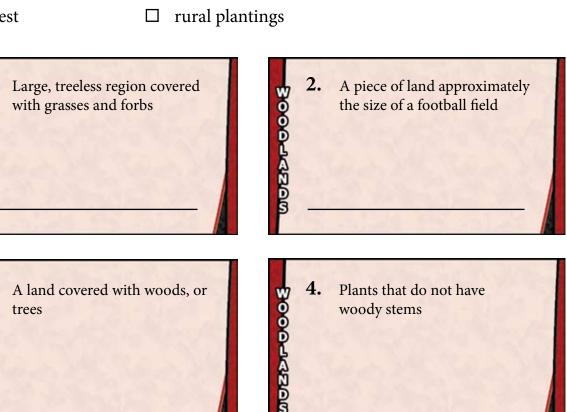
3.

BOOD-LARDIN

MUENPROOF

- \Box forest ecosystem
- \Box forest floor
- □ grasses
- □ herbaceous plants □ lowland deciduous
 - forests
- \Box native forests
- \Box non-flowering plants
- □ nutrients
- □ photosynthesis
- \square prairie
- □ rural
- rural plantings

- saplings
- □ shelterbelt
- \Box shrubs
- \Box trees
- □ understory
- □ upland deciduous forests
- \Box vines
- □ western coniferous forests
- \square woodland
- \Box woody draws



Woodlands Vocabulary and Definitions

5. An area that contains organisms (living things) interacting with one another and with their non-living environment

6. 8000-1-4200

Trees and other vegetation, wildlife, and non-living things such as soil and water

7. The process of a green plant using energy from the sun, along with materials from soil, water, and air, to make its own food

MUENPROOE

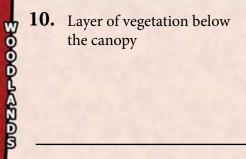
BOODTATION



MOERD-GEOGE

The tallest and largest trees in a forest

9. Roof of the forest; formed by crowns of dominant and medium-sized trees



11. Thin, young trees

12. Ground-level of a forest; made up of fallen leaves, branches, dead trees, and other plant litter

Woodlands Vocabulary and Definitions

BOOD-LARDIN

13. Tiny life forms that feed BOOD-LARDIN on dead plants, dead animals, and animal droppings

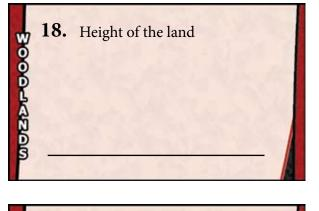
14. Substances that are necessary for living things to grow and maintain life

15. Trees that lose their leaves **MUENPROOE** each fall; hardwood trees

16. Trees with cones and BOODTAZOW evergreens

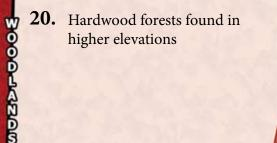
needles; softwood trees;

17. Naturally occurring BOOD-LARDIN forests



19. Hardwood forests found on low-lying land; bottomland forests

MUENPROOF



Woodlands Vocabulary and Definitions



Woodlands Vocabulary and Definitions

29. Small woodlands in the BOOD-LARDIN Badlands that contain trees and brush

30. Animals eating leaves, stems, and buds from plants

31. Plants that twist along the ground or climb up shrubs and trees in order to reach sunlight

MUZINFOOOE

JOOD-14200

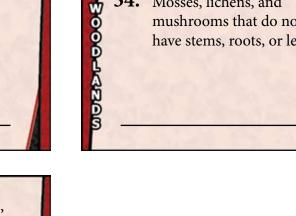
BOOD-LARDIN

32. Plants with hollow, non-woody stems and narrow leaves

33. Native wildflowers with BOOD-LARDIN deep roots

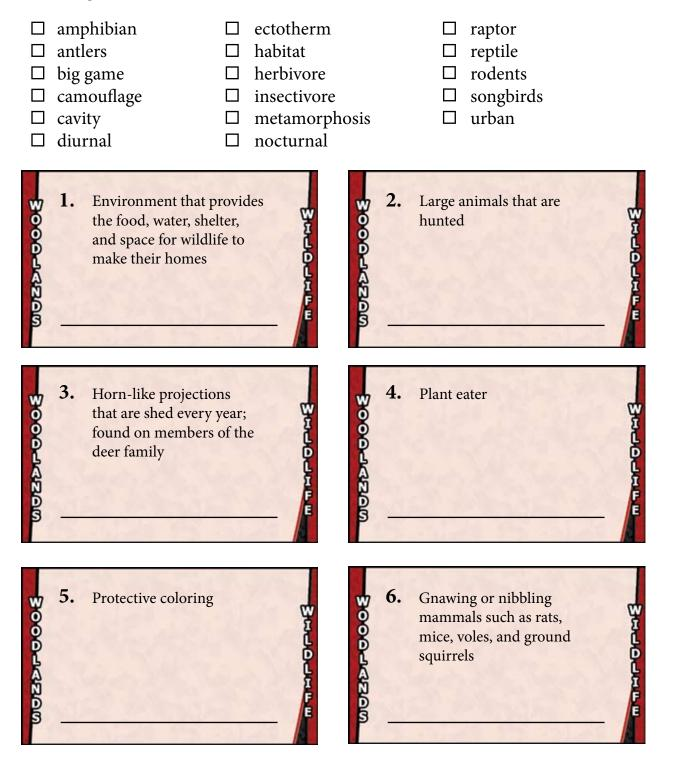
34. Mosses, lichens, and mushrooms that do not have stems, roots, or leaves

35. A plant community of trees, **MUENPROOF** shrubs, and herbaceous plants that covers an area

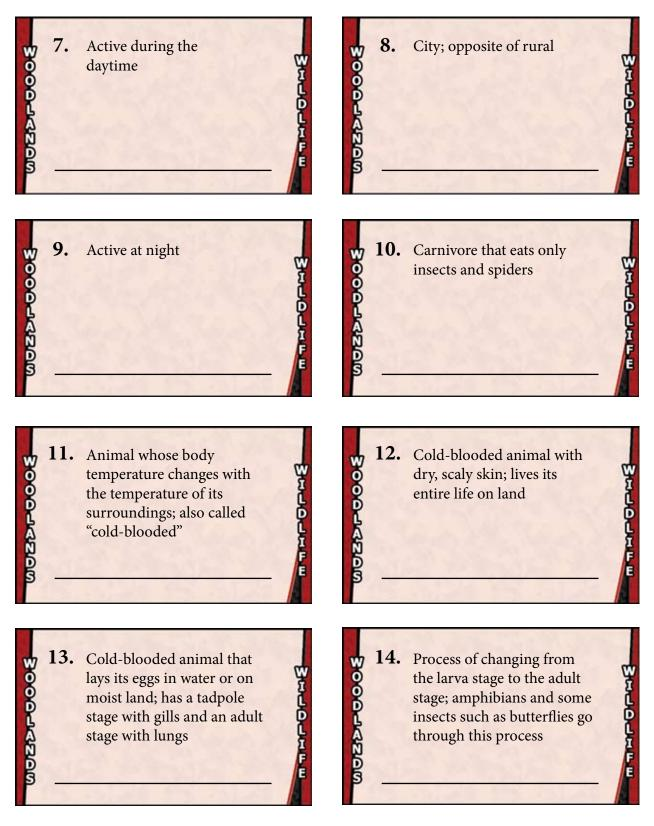


Woodlands Wildlife Vocabulary and Definitions

Match each definition with a word from the list. These boxes may be used as game cards or for other methods of review.



Woodlands Wildlife Vocabulary and Definitions



Woodlands Wildlife Vocabulary and Definitions

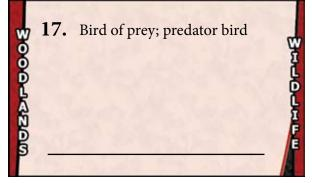
15. Open space in a dead or dying tree where wildlife raise their young

Sandonan m

MUZER-000

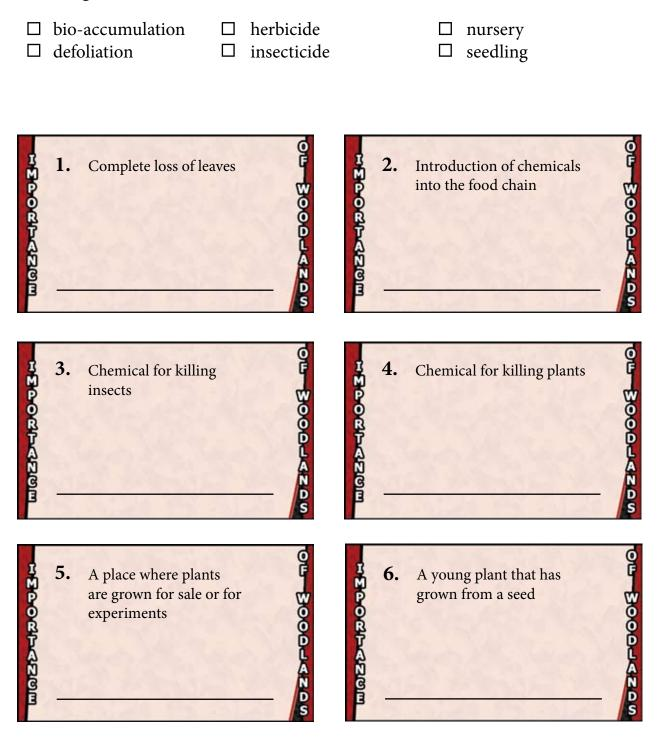
16. Small, perching birds that sing a variety of different songs

Sandona a



The Importance of Woodlands Vocabulary and Definitions

Match each definition with a word from the list. These boxes may be used as game cards or for other methods of review.



Woodlands Magic Square Vocabulary

Select the best answer for each of the Woodlands terms from the numbered definitions (on page D2). Place the number in the proper space in the Magic Square Box below. If the total of the numbers is the same across and down, you have found the magic number!

- A. dominant trees
- D. coniferous trees E. deciduous trees
- G. browsing

- B. canopy
- C. understory

- H. defoliation
- F. shelterbelts I. bio-accumulation

E	I	D
F	B	A
н	C	G

Magic Number = _____

NOTE: TO MAKE THIS PUZZLE WORK, NUMBERS 1, 3, 4, AND 11 ARE NOT USED.

- 2. Long rows of trees that provide shelter from the wind.
- 5. Animals eating leaves, stems, and buds from plants.
- 6. Trees that have needles.
- 7. The layer of vegetation below the canopy.
- 8. When chemicals are entered into the food chain.
- 9. Often referred to as the roof of the forest.
- 10. Trees that lose their leaves each fall.
- 12. Complete loss of leaves.
- 13. The largest and tallest trees in the forest.

Riparian Areas

Objectives

As a result of the experiences in this unit on the Riparian Areas of North Dakota, each student will be able to:

- Define riparian areas and their importance;
- Understand the importance of watersheds and their impacts on the renewable resource of water;
- Identify, describe, and discuss the importance of wildlife and plants found in and around riparian areas;
- Identify and locate the river systems of North Dakota;
- Identify, describe, and understand the importance of the various fish found in North Dakota;
- Understand the impact and importance of riparian areas in reducing flooding;
- Validate the outdoor recreation and aesthetic value of riparian areas;
- Scrutinize positive and negative impacts of development in riparian areas in North Dakota; and
- Understand the importance of riparian areas to North Dakota and how each individual can play a part in the preservation of them.

NAME	
TATTATAT	_

Riparian Areas

KWL—Use this activity prior to beginning your unit of study to determine the prior knowledge of your students.

K	W	L
What I Know	What I <i>Want</i> to Know	What I Have <i>Learned</i>

Riparian Areas Discussion Questions

- 1. Explain the water cycle.
- 2. Explain how watersheds work.
- 3. Explain differences between the Great Divide and the Northern Divide.

- 4. Explain why the final destination of all river systems is an ocean.
- 5. Describe Lake Sakakawea.
- 6. Describe the path taken by the Missouri River from its source to its final destination.

- 7. Describe the path taken by the James River from its source to its confluence with the Missouri River.
- 8. Describe the path taken by the Red River from its source to its final destination.

- 9. Explain differences in riparian zone widths.
- 10. Explain the difference between deciduous and coniferous trees.

11. Describe the layers of a forest.

Riparian Areas Wildlife Discussion Questions

- 1. Explain how to tell the difference between the pike family and the perch family of fish.
- 2. Explain why Lake Sakakawea is good habitat for walleye.
- 3. Describe the dorsal fins of sunfish.
- 4. Describe channel catfish.

5. Describe the paddlefish.

6. Explain a fish hatchery and its purpose.

- 7. Describe minnows.
- 8. Explain why carp is a nuisance fish.
- 9. Describe mussels.
- 10. Describe how aquatic insects are helpful.
- 11. Name and describe some amphibians of North Dakota.

12. Name and describe riparian turtles of North Dakota.

13. Describe the beaver.

- 14. Explain how river otters play.
- 15. Describe the masked shrew.
- 16. Describe the drumming of ruffed grouse.
- 17. What are raptors and how do they help maintain the balance of nature?
- 18. Describe the nest of the bald eagle.
- 19. Explain how turkey vultures feed their young.

The Importance of Riparian Areas Discussion Questions

- 1. Explain how riparian forests are important in the oxygen cycle.
- 2. Explain why trees are important on riverbanks.
- 3. Explain how Dutch elm disease is spread and what it has done in North Dakota.
- 4. Explain what happens when eggs of pallid sturgeon and paddlefish are overharvested for caviar.
- 5. Explain how personal watercraft and motorboats may be harmful to wildlife.
- 6. Describe the North Dakota Wildlife Action Plan.

Riparian Areas Vocabulary and Definitions

Match each definition with a word from the list. These boxes may be used as game cards or for other methods of review.

- □ browsing□ canopy□ coniferous trees
- □ continental divide
- □ creek
- □ dam

RED-ARMAR

BUDARHAZ

- □ deciduous trees
- ☐ decomposers
- □ ecosystem

- □ forbs
- □ forest ecosystem
- □ grasses
- □ non-flowering plants
- □ Northern Divide
- \Box nutrients
- \Box renewable resource
- □ reservoir
- □ riparian area


- □ river
- □ river basins
- \Box river system
- □ sandbar
- □ saplings
- □ stream
- □ tributary
- □ understory
- □ vines
- \Box watershed

1. A body of running water within a channel

RHO ARHAZ

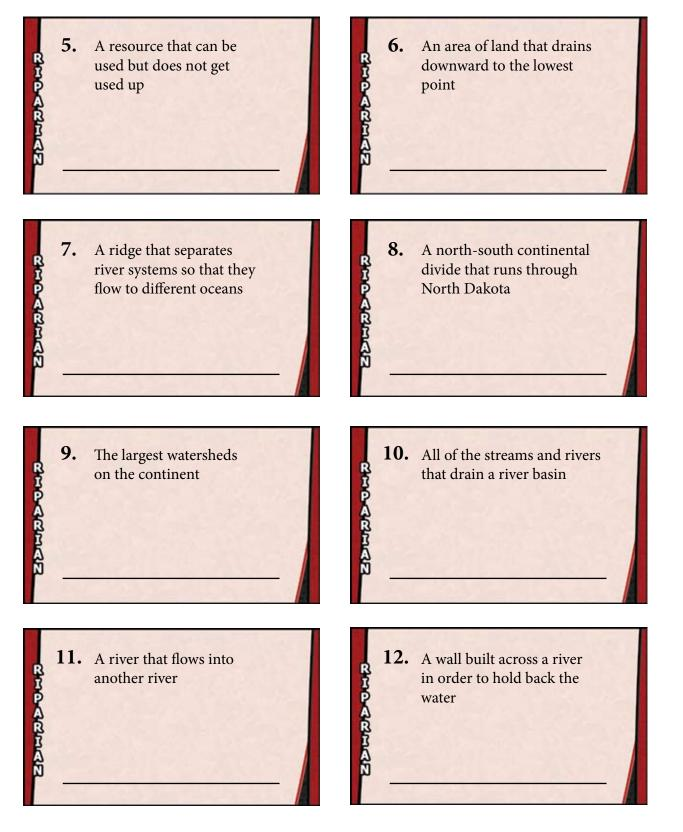
2. The area of vegetation that borders and is influenced by a stream; also called "riparian zone"

3. A natural stream of water that empties into an ocean, a lake, or another stream



NAME__

Riparian Areas Vocabulary and Definitions



HABITATS OF NORTH DAKOTA—RIPARIAN AREAS

NAME__

Riparian Areas Vocabulary and Definitions

14. An area that contains **13.** A lake that is formed by RUD ARHAZ RHPARHAZ the water held back by a organisms (living things) dam interacting with one another and with their non-living environment **15.** Trees and other **16.** Trees that lose their leaves **BHDABHAZ** RHDARHAZ vegetation, wildlife, and each fall non-living things such as soil and water **18.** Roof of the forest; formed **17.** Trees with needles; REP AREAR Rep Areaz by crowns of dominant and evergreens medium-sized trees **19.** Layer of vegetation below 20. Thin, young trees **BUDARMAZ** BHD ARHAR the canopy

NAME_

Riparian Areas Vocabulary and Definitions

22. Plants that twist along the 21. Animals eating leaves, **BUDABHAZ** RHD-ARHAZ stems, and buds from ground or climb up shrubs and trees in order to reach plants sunlight 23. Plants with hollow, **24.** Native wildflowers with **BHDABHAE** RHDARHAZ non-woody stems and deep roots narrow leaves 25. Mosses and other plants **26.** Tiny life forms that feed on BED ABERAR RHPARHAR that do not have stems, dead plants, dead animals, roots, or leaves and animal droppings **27.** Substances that are necessary **28.** A ridge of sand formed by RHPARMAR BUDARMAR the current of the water in for living things to grow and maintain life a river

Riparian Areas Wildlife Vocabulary and Definitions

Match each definition with a word from the list. These boxes may be used as game cards or for other methods of review.

□ anglers

 \Box barbels

 \Box cavity

REPAREAR

 \Box camouflage

□ carnivores □ carrion

□ crustaceans

 \Box aquatic insects

 \Box aquatic nuisance

species

- \Box dorsal fin
- □ ectotherm
 - Endangered Species Act

SHUDUHE

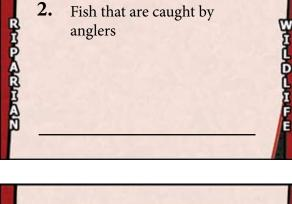
Ē

- □ exoskeleton
- \Box fish hatchery
- \Box freshwater
- □ furbearer
- □ gamefish
- □ habitat

- □ herbivore
- □ insectivore
- □ mussels
- □ omnivore
- □ plankton
- □ raptor
- \Box rodents
- \Box swim bladder
- \Box upland game birds
- \Box waterfowl

1. Environment that provides the food, water, shelter, and space for wildlife to make their homes

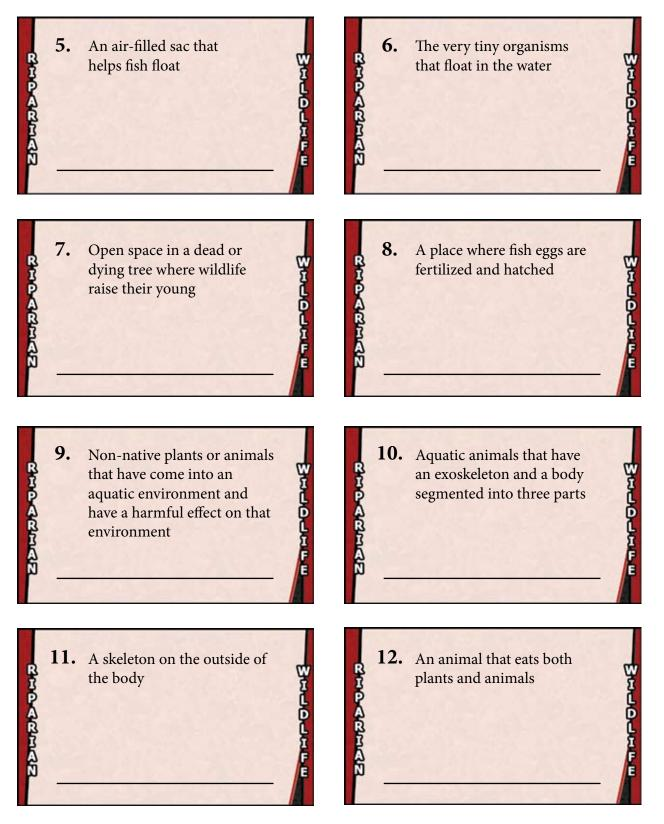
3. People who fish



4. Fin on the back of a fish REPAREAZ Saroraee

HABITATS OF NORTH DAKOTA-RIPARIAN AREAS

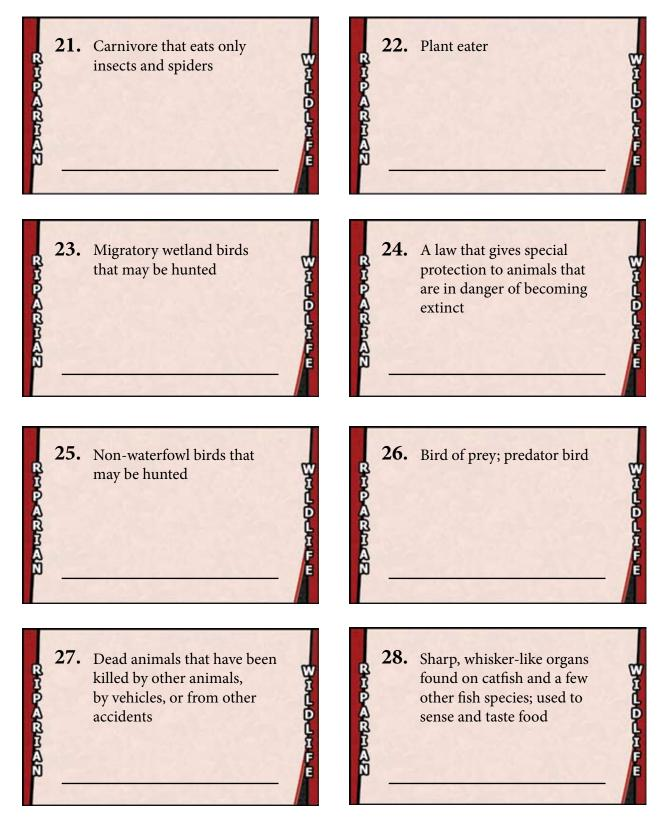
Riparian Areas Wildlife Vocabulary and Definitions



Riparian Areas Wildlife Vocabulary and Definitions

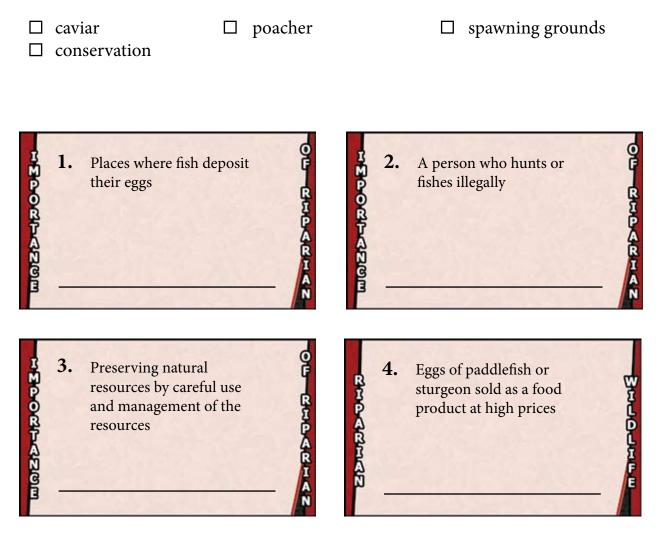


Riparian Areas Wildlife Vocabulary and Definitions



The Importance of Riparian Areas Vocabulary and Definitions

Match each definition with a word from the list. These boxes may be used as game cards or for other methods of review.



NAME_____

Riparian Areas Magic Square Vocabulary

Select the best answer for each of the Riparian Area terms from the numbered definitions (on page D2). Place the number in the proper space in the Magic Square Box below. If the total of the numbers are the same across and down, you have found the magic number!

A. aquatic nuisance species

C. continental divide

- D. ectotherm E. poacher
- B. cavity

- F. riparian area
- G. river system
- H. swim bladder
- I. watershed

E	I	D
F	B	A
н	С	G

Magic Number = _____


NOTE: TO MAKE THIS PUZZLE WORK, NUMBERS 2, 3, AND 10 ARE NOT USED.

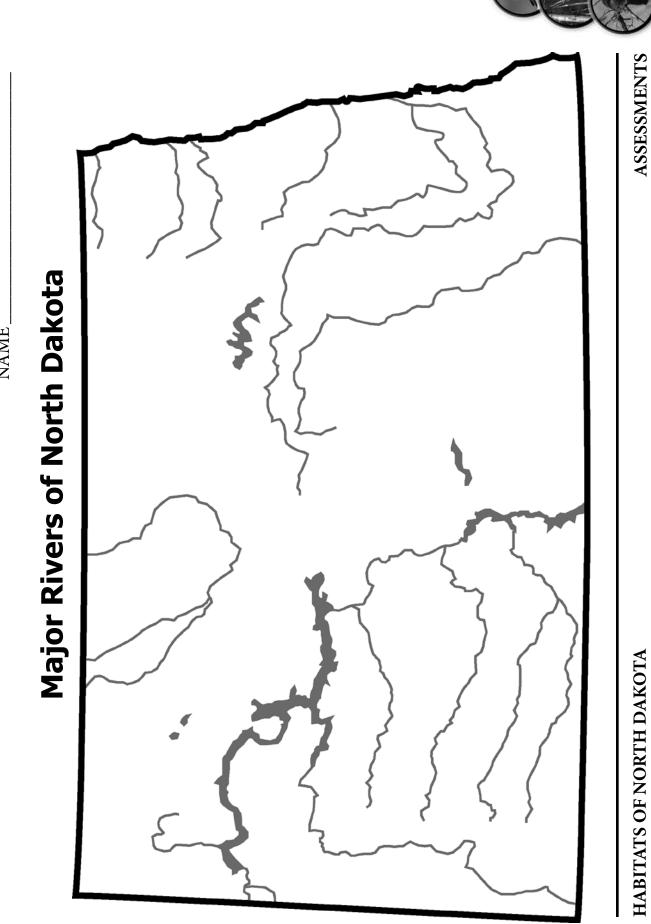
- 1. The area of vegetation that borders and is influenced by a stream.
- 4. Streams and rivers that drain a river basin.
- 5. An animal whose body temperature changes with the temperature and is sometimes referred to as "cold-blooded."
- 6. A ridge that separates river systems so that they flow to different oceans.
- 7. An area of land that drains downward to the lowest point.
- 8. An open space in a dead or dying tree where wildlife raise their young.
- 9. A person who hunts or fishes illegally.
- 11. An air-filled sac that helps fish float.
- 12. Non-native plants or animals that have come into an aquatic environment and have a harmful effect on that environment.

Assessments

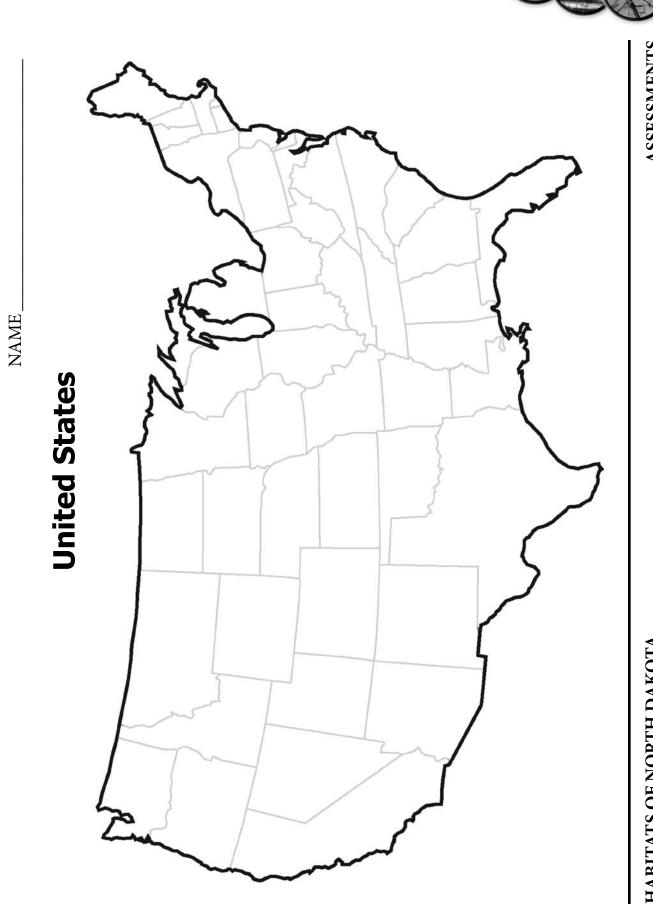
A variety of assessments is included in this unit.

- A pre-assessment KWL Chart precedes each unit. This will assist you in finding out what the students Know about the subject, what they Want to learn, and what they ultimately Learned after the unit was completed. The L would also be considered a post-assessment tool (i.e., Did the students learn what you wanted them to learn?).
- Several forms of assessments are included (i.e., T-charts, compare and contrast charts, Venn diagrams, magic square vocabulary, checklists, rubrics, etc.) to assist you in assessing your students before, during, and after a unit of study. Several rubrics are included and will assist you in evaluating the progress of students' work based on certain criteria. In order for you to know if student learning has occurred, the degrees of understanding, frequency, or effectiveness need to be assessed. Additional rubrics can be created by you for any project you wish to include by logging on to www.teach-nology.com, then clicking on Rubrics, and then scrolling down to General Rubric Generator. Several pre-generated rubrics are available for classroom use (i.e., Map Rubric Maker, Project Rubric Generator).
- A magic square vocabulary activity is prepared for each habitat. This activity can be used as a worksheet or as a summative assessment to see if the students have learned the vocabulary for a particular habitat.
- Several activities suggest students create a mind map, or graphic organizer, to complete an assignment.





NAME_

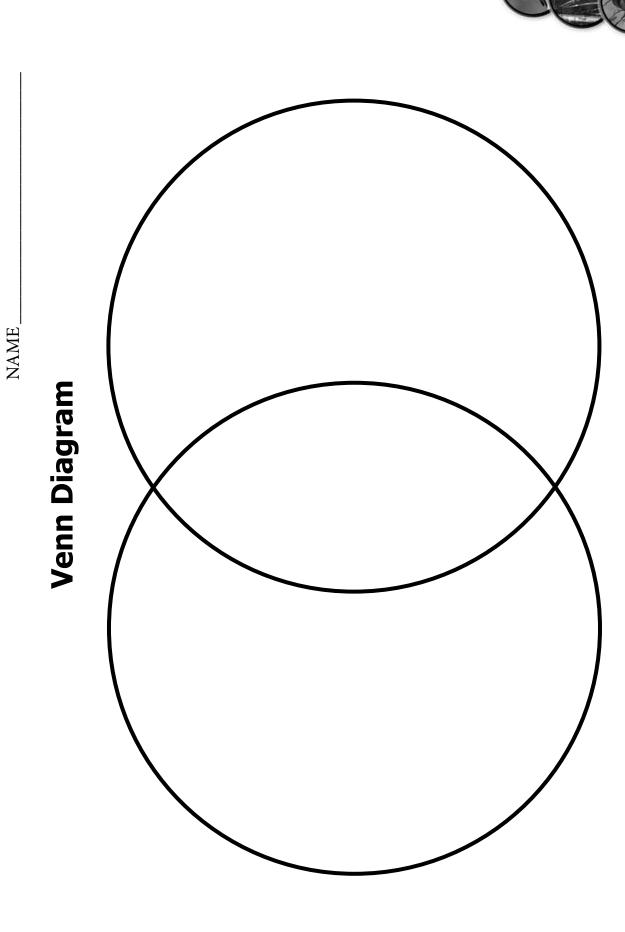


ASSESSMENTS

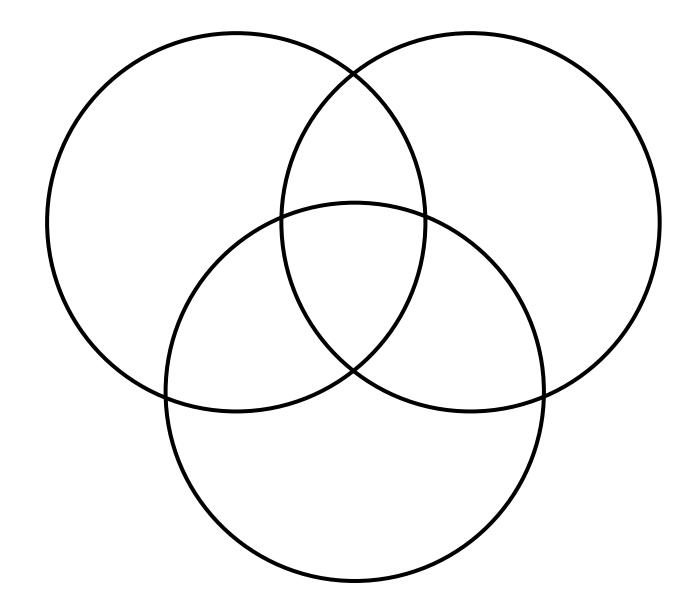
United States and Canada



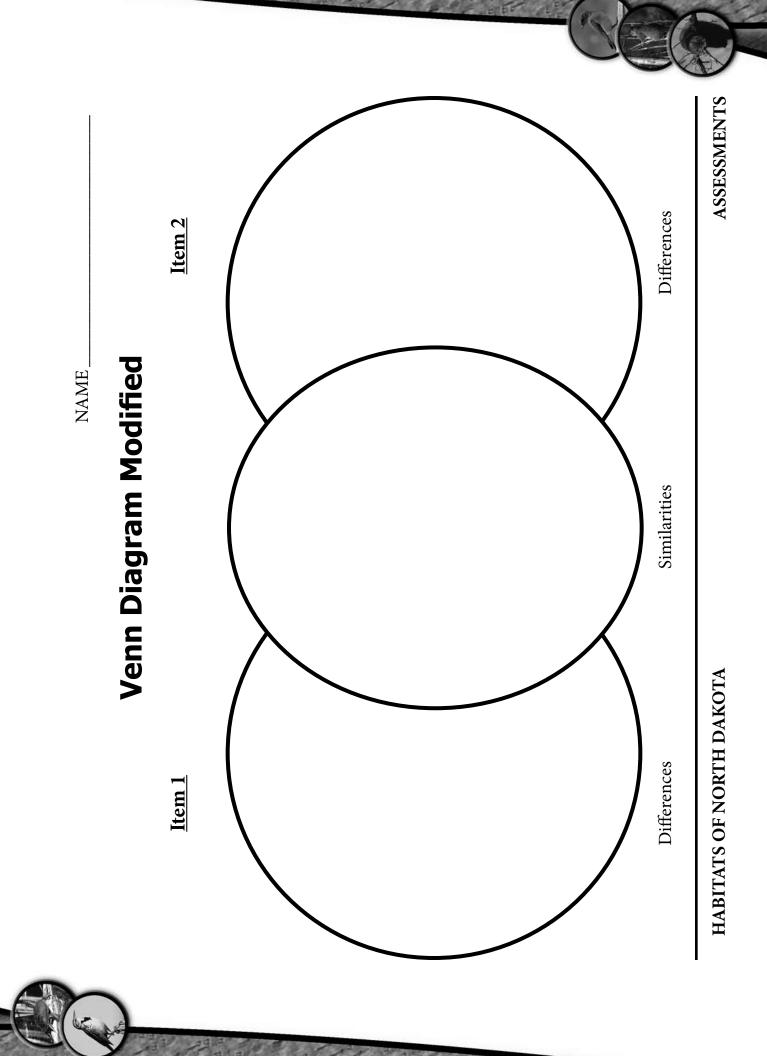




Venn Diagram



HABITATS OF NORTH DAKOTA



T-Chart



Forb, Tree, or Shrub (Draw and Color)

Description of Plant Distinguishing Features One thing I would share **Drawing of Plant** with others about this plant-

Argument Chart

Viewpoint	Support	Opposing Viewpoint
Teacher's Comment	S	

HABITATS OF NORTH DAKOTA

Compare and Contrast Diagram

Concept 1

Concept 2

	How Alike?		
	How Different	<u>?</u>	

HABITATS OF NORTH DAKOTA

HABITATS OF NORTH DAKOTA

NAME____

Carnivore, Herbivore, Omnivore Chart

Choose several animals from North Dakota, list them under Name of Animal, write the Type of Habitat (e.g., prairie, wetland, etc.), and place an X under the type of animal each is.

Omnivore			
Herbivore			
Carnivore			
Type of Habitat			
Name of Animal			

ASSESSMENTS

Examples	
Answer	
Question	

	Examples
	Answer
	Question

Examples	
Answer	
Question	

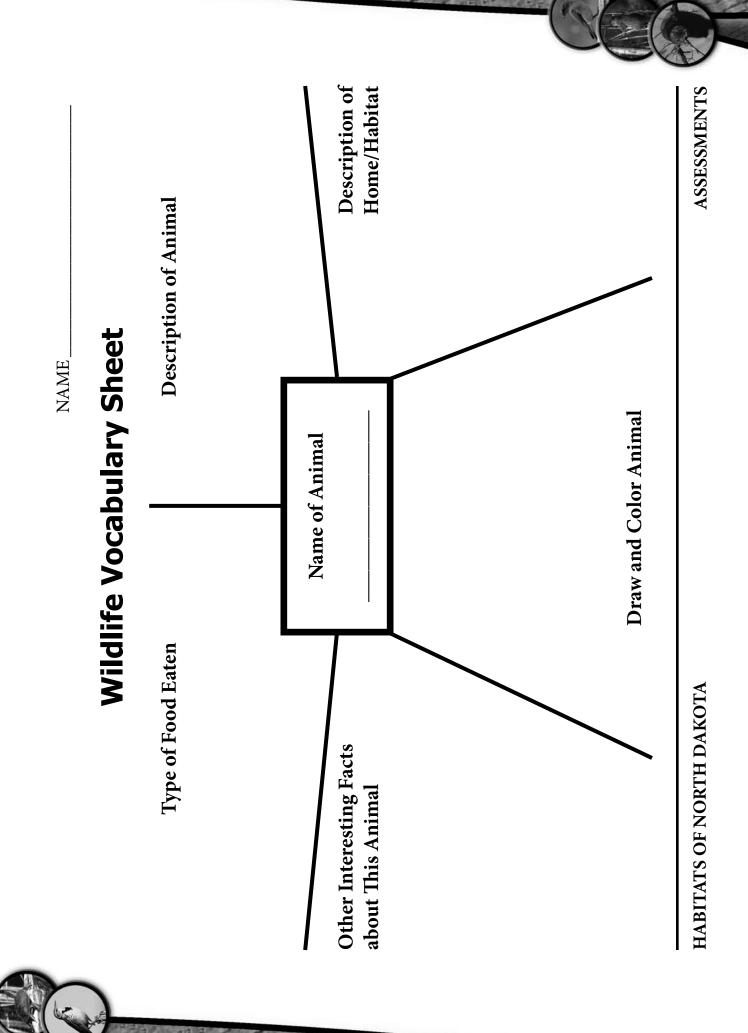
➤ western hognose snake ➤ redbelly snake body temperature changes with the temperature of its surroundings. A reptile is an ectotherm whose What is a reptile?

Examples Answer Question

NAME

Three-Column Notes: Plants or Wildlife

Sample Exercise:



Title of Work_

Date_

Name___

Cooperative Group Rubric

		Criteria			Points
	Beginning	Developing	Accomplished	Exemplary	
Research Information	Does not collect information.	Contributes little information.	Contributes information that relates to the topic.	Contributes a great deal of important information.	
Cooperates with Group Members	Never cooperates.	Seldom cooperates.	Usually cooperates.	Always cooperates.	
Shares Information	Keeps information to self and does not share with group.	Shares some information with the group.	Shares important information with the group.	Communicates and shares all information with the group.	
Listens to Group Members	Always talking and never allows others to speak.	Talks much of the time and rarely allows others to speak.	Talks too much at times, but usually is a good listener.	Balances listening and speaking well.	
Shares Responsibility	Always relies on others to complete assignments.	Rarely does work. Needs constant reminders to stay on task.	Usually does the work. Seldom needs reminders to stay on task.	Always does assigned work without being reminded.	
				Total 🔿	

55

Comments:

ASSESSMENTS

Title of Work_

Date_

Name___

Poster Board Rubric

		Criteria			Points
	8	12	16	20	
Eye-Catching Creative Display	Not eye-catching to the observer.	Sort of eye-catching: lacks color and creativity.	Eye-catching.	Captivating display. Exceptionally eye-catching.	
Accurate Information for of North Dakota	No information was given.	Some information was given.	Accurate information was given.	Additional information was given.	
Group Participation	Group did not work cooperatively. One person did all the work.	Group sort of worked cooperatively. All the work was done by 1–2 people.	The group did well together and shared most tasks equally.	The group worked exceptionally well together. All tasks were shared equally.	
Written or Oral Presentation of Display	Nothing was shared. Work was not completed.	Most of the presentation was complete, but a little disorganized in presenting.	Good presentation. Information was complete. Sharing was equal by all members of the group.	Exceptional presentation. Complete information. Colorful. Presenters exhibited enthusiasm.	
				Total= 60 pts ា	

Comments:

ASSESSMENTS

Title of Work_

Date_

Name___

of North Dakota Game Rubric

		Criteria			Points
	11	14	17	20	
Name of Game is Clearly Seen on the Board	Lettering is difficult to see (too small or too light).	Lettering is adequate but not lined up neatly or clearly written.	Clearly written (neat, dark lettering), but not completely professional in looks.	Bold, clear lettering, which stands out on the board. Very professional looking.	
Creative, Colorful, Captivating Board	Board lacks creativity, color, and does not draw in the players.	Board has some degree of creativity but lacks color and may or may not draw in the players.	Board is creative, colorful, and draws in the players.	Board is exceptionally creative, colorful, and draws in the players.	
Directions for the Game	No clear directions are given.	Some clear directions are given.	Directions are clear to players.	Directions are exceptionally clear to players (examples are given).	
Object of Game and Number of Players	Object of game and number of players are not stated on the board.	Object of game and number of players are somewhat clearly stated on the board.	Object of game and number of players are clearly stated on the board.	Object of game and number of players are clearly stated on the board with examples given for clarity.	
Materials Needed (e.g., dice, cards, markers)	No list of materials is stated on the board.	A partial list of materials is stated on the board.	A complete list of materials is stated on the board.	A complete list of materials along with illustrations is stated on the board.	
				Total=100 pts 🔿	

Comments:

Formal Debate Guidelines

Note: This is a formal debate. Teachers may choose to use a more informal format where the assigned two teams do not adhere to stringent time frames and just take turns expressing views for their sides.

Objective of Assignment:

Students will engage in a debate focused on two opposing views. Engaging in this structured event requires each student to critically evaluate current evidence, examine personal convictions based on values and beliefs, and synthesize relevant information to provide detailed information so that others may make an informed decision.

Format:

- 1. Two teams will be assigned. One team will create an affirmative presentation while the other team will be responsible for creating a negative or opposing presentation. Involvement by each student is required.
- 2. Debate guidelines:
 - a. Affirmative Plan: 4 minutes. This is their introduction. What will they be discussing and why? They need to get everyone's attention.
 - b. **Negative Rebuttal: 2 minutes**. This is a direct rebuttal to the Affirmative Plan. This team addresses only those issues identified in the Affirmative Team's introduction.
 - c. **Negative Plan: 4 minutes.** This is their introduction. They need to get everyone's attention. What will they be discussing and why?
 - d. Affirmative Rebuttal: 2 minutes. Direct rebuttal to the negative plan. This team addresses only those issues identified in the Negative Team's introduction.
 - e. 10-minute break for preparation/adjustment to argument.
 - f. **Negative Argument: 10 minutes.** This is the body of the speech. Tell students to present all the information they have gathered. Have them use facts, stats, and sources to argue their side. The Affirmative Team cannot interrupt during this argument.

- g. Affirmative Cross Examination: 8 minutes. Have students ask the tough questions, demand answers, and do anything and everything they can to counter the argument of the negative. The Negative Team does not ask questions. Their role is to provide answers only.
- h. Affirmative Arguments: 10 minutes. This is the body of the speech. Again, have students lay it all out—facts, stats, sources, and have them argue their side. The Negative Team cannot interrupt during this argument.
- i. **Negative Cross Examination: 8 minutes.** Have students ask the tough questions, demand answers, and do anything and everything they can to counter the argument of the negative. The Affirmative Team does not ask questions. Their role is to provide answers only.
- j. 10-minute break to prepare for closing.
- k. Affirmative Closing: 5 minutes. Tell students to use emotion for a big ending. They've seen the "TV lawyers" present their closings... do it here!
- 1. Negative Closing: 5 minutes...same thing...here's their chance!
- 3. Involvement by each student is required.

Children's Literature Checklist
To be used by students when creating their own piece of literature.
□ Book jacket/cover is eye-catching and appealing to the reader.
☐ Title is captivating and colorful.
□ Author's and illustrator's names are shown on the cover.
Sentences are complete. Each sentence contains a subject and a predicate.
Proper grammar and punctuation are used.
Quotation marks are used to show when someone is speaking.
Paragraphs are used as needed.
All words are spelled correctly.
□ Words are either written or typed legibly.
Illustrations appropriately relate to the story.
Illustrations are neatly drawn and are colorful, if color is used.
☐ The story makes sense to the reader.
Characters are described or illustrated in a way that the reader can identify with them.
□ A brief biography of the author is written on the back cover.

A DVD discussing the five habitats of North Dakota is included so that students can view the actual habitat being studied. The DVD has been produced by the Game and Fish Department and features North Dakota students interacting in the natural habitat settings.

Books

- Have students research and create a class book for one of North Dakota's habitats. Divide the book into chapters in which each chapter gives information on the components that are needed for a habitat to survive. These components include food, shelter, air, water, and space. This assignment could also be a small group activity. (A Children's Literature Checklist can be found in Assessments.)
- Have students create an ABC Alphabet Book on one of the five habitats of North Dakota (e.g., Wetlands: A = Aquifers, B = Birds of the Wetlands, C = Cattails.) Illustrate each page and share it with another classroom or place it in the school library.
- ▶ Have students create a Glossary on one of the five habitats that includes illustrations and definitions that younger children in lower grades could understand. Have students share with others in the classroom or place it in the school library for use by other students.
- Have students use vocabulary words to create a book or comic book depicting one of the five habitats found in North Dakota. Include words, definitions, and illustrations.
- Have students create a class poetry book on one of the five habitats found in North Dakota, in which each student creates a poem on one page with illustrations.
 (Various Poetry types can be found under the "Poetry" heading in this section.)

Brochures

Have students create a brochure encouraging the development of one of the habitats in North Dakota.

Debate Ideas

Have students debate which habitat is the best for wildlife. Students may be divided into groups, and various groups representing one animal would debate each other. (Formal Debate Guidelines and an Argument Chart can be found in the Assessments section.)

Diorama

Using a shoe box or something about that size, have students create an authenticlooking habitat for the unit of their choice highlighting one animal and the various plant life of the area.

Drawing

- Have students draw a plant or animal found in one of North Dakota's habitats (i.e., wetlands, prairie, Badlands, riparian areas, woodlands). Have them include characteristics and facts about each plant or animal. Extension: Create a book of ______ Animals or _____ Plants with illustrations, facts, characteristics, and other interesting information.
- Have students choose an animal found in North Dakota and draw it as it looks when it is young and when it is an adult. Using the T-Chart, list on the left side of the T characteristics of that animal when it is young and on the right side of the T the characteristics of it when it is an adult. (A reproducible blank T-Chart can be found in the Assessments section.)

Electronic Presentations

▶ Have students create an iMovie, PowerPoint, movie, or another electronic media to illustrate and describe through text, animations, clip art, etc., information about one of North Dakota's habitats.

Games

- Have students create a North Dakota Board Game on the habitat of their choice. (A reproducible Board Game Rubric can be found in the Assessments section.)
- ▶ Have students play these games using questions from the habitat unit of their choice: BINGO, *Jeopardy*, *Wheel of Fortune*, Trivial Pursuit, *Who Wants To Be A Millionaire*, \$100,000 Pyramid, Twenty Questions, etc. The following sites may be helpful:
 - http://teach.fcps.net/trt10/PowerPoint.htm
 - http://www1.umn.edu/ohr/teachlearn/tutorials/powerpoint/games.html
 - Suggested categories for any North Dakota habitats might include: Types of ____; Wildlife in ____; Plants in ____; Flood Control of ____; Recreation and Aesthetics of ____; Impact of ____; Preservation of ____. The teacher or students can add to the categories depending on what habitat is chosen.

▶ *Habitats of North Dakota* BINGO—Have students fill in the blank boxes with words provided from the habitat unit being studied. Cut out the Vocabulary Cards provided. The caller will select a card, read the definition, and the students will place a marker on the word that matches the definition. When BINGO is called, the student must read the word and give the definition before it is counted. (Note: This may be used as an assessment tool.)

Graphic Organizers

Have students choose one species of animal from one of the habitats found in North Dakota (i.e., mammals, amphibians, reptiles, fish, and birds) and graphically create a food chain for that animal.

Montage/Collage

Have students find illustrations, words, descriptions, art, etc., to depict a type of habitat found in North Dakota, and create a montage or collage to be glued on poster paper and displayed.

Poetry

- Have students create poetry about one, all, or a combination of North Dakota's habitats:
 - **Couplets** (Two-line stanza that rhymes).
 - Triplets (Three-lined poems). Patterns include ABB (two of the lines rhyme), AAA (all three lines rhyme), ABC (no lines rhyme). A triplet can be written in the shape of a triangle and can be read by starting at any corner.
 - ► Haiku
 - Line 1—five syllables Line 2—seven syllables Line 3—five syllables
 - ▶ Cinquain
 - Line 1—one word (title) Line 2—two words (describe the title) Line 3—three words (describe an action)
 - Line 4—four words (describe a feeling)
 - Line 5—one word (refer back to the title)

- **Diamonte** (Diamond)
 - Line 1—one noun (subject #1)
 - Line 2—two adjectives (describing subject #1)
 - Line 3—three participles (ending in –ing, telling about subject)
 - Line 4—four nouns (first two related to subject #1, second two related to subject #2)
 - Line 5—three participles (about subject #2)
 - Line 6—two adjectives (describing subject #2)
 - Line 7—one noun (subject #2)
- ► **ABC Poetry** (Start with A and go through the alphabet writing a word for each letter. You may make several sentences, but the information should be about North Dakota.)
- Acrostic Poems (The first letters of the line spell out a word that has something to do with the poem).
- Lanterns (A Japanese poem that is written in the shape of a Japanese lantern).
 Line 1—one syllable
 - Line 2—two syllables
 - Line 3—three syllables
 - Line 4—four syllables
 - Line 5—one syllable

Research Activities and/or Assessment

- Several specific examples are given throughout the Activities section to aid both the teacher and students in researching part or all of a North Dakota habitat.
- Assign individuals or small groups to research and demonstrate their knowledge of one of the habitats of North Dakota through one of the formats listed below. The blank lines can be filled in using one of the habitats found in North Dakota. Sample research assignments include:
 - Types of _____;
 - Wildlife of the _____;
 - Plants of the _____;
 - ► Food chain of an animal of the _____;
 - ► The importance of _____;
 - Natural flood control for _____;
 - Improving water quality of _____;
 - Recharging groundwater in _____;
 - Public use of _____;
 - Threats to _____; or
 - Saving ______.

4

Examples of ways to research North Dakota habitats include the following:

- Report (written or oral), radio broadcast (tape player), news reports, oral histories of events, television report (PowerPoint), commercials, interviews, TV talk shows, weather reports
- Student-generated bulletin board on topic, map, mobiles, brochures, model or diorama, illustrated and written book on topic, scrapbooks, cartoons
- Slide presentations (electronic or created on left-over laminated sheets and placed on an overhead projector), PowerPoint or iMovie
- Student-generated tests of the material covered
- Demonstrations, dramatized legends and myths, plays (puppet or real life parts), role plays, simulations, skits
- Jump rope rhymes/poetry, song writing to fit a topic, tongue twisters, crossword puzzles, timelines
- Be creative! Think of other ways you can demonstrate the knowledge of your topic!

Small Groups

Divide the students into small groups and have them choose a habitat that interests them. Have students research, write, and perform a short play about some part of one habitat in which they are interested. Include wildlife, plants, food chain, etc. Puppetry could also be used.

T-Chart

Have students list and illustrate a minimum of _____ species of wildlife or plants found in North Dakota on the left side of the T and describe on the right side its characteristics and features or why each particular animal/plant is important. (A reproducible blank T-Chart can be found in the Assessments section.)

Vocabulary/Spelling

Use the vocabulary words for one of the habitats as spelling words. Suggestions for use:

- Have students write each word in a complete sentence that would tell the reader through context its meaning.
- Divide the students into teams and have a SPELLDOWN. One student is asked to spell a word when it is his/her turn. If the word is spelled correctly, the student remains standing and moves to the back of the line to be in turn again. If the word is misspelled, the student must sit down and wait until all other team members have been eliminated.

- Play SPARKLE, a variation of SPELLDOWN. Have students stand by their desks (or sit on them). Determine a point for starting and state the first word to be spelled. The first person in the order gives the first letter, the next person gives the second letter, the third person gives the third letter, etc. When the last letter is spelled in the word, the next person in line says SPARKLE and needs to be seated. The next word is given, and the next person in line begins with the first letter, the second person gives the second letter, etc., until SPARKLE is called again and another student is eliminated.
- ▶ Have students alphabetize the words by using the game cards provided in the Vocabulary sections. Students can partner and check each other for accuracy.
- ▶ Have students write each word as a mirror image (write the words from right to left). This is a strong activity as it promotes greater brain activity and concentration.
- ▶ Have students divide the words into syllables, placing the accent on the correct syllable.
- Students may partner and give each other a spelling test (written and/or oral).
- Vocabulary Cards: These cards may be used as game cards or other methods of review.

Writing Activities

- Have students choose a species of wildlife from any of the habitats studied and write a story about its life as it roams through the various ecosystems. Have them explain in detail the experiences their animal encountered in each habitat. They may want to name their animal to make the story more realistic and entertaining.
- ▶ Have students choose one habitat and write a letter to the editor of a newspaper (fictional or real) giving their views on the importance of maintaining or restoring that particular habitat for future generations.
- Have students write a hypothetical (or real) letter to their local newspaper expressing their views on preventing damage to a chosen North Dakota habitat that may include a number of factors including pollution, development, drainage, etc.
- Have students imagine what it would be like in North Dakota if one of the habitats was absent. How would their lives be different if they could not experience that particular habitat?
- Have students choose a plant or animal found in one of North Dakota's habitats and write a story from their personified plant's or animal's point of view.

Books

Have students create an illustrated book on the four major types of wetlands found in North Dakota (i.e., temporary, seasonal, semi-permanent, and permanent). (A Children's Literature Checklist can be found in Assessments.)

Brochures

▶ Have students design and produce a 3-fold brochure to be used for tourism on the characteristics and locations of wetlands in North Dakota.

Debate Ideas

- Have students debate both the positive and the negative aspects of wetlands. (Formal Debate Guidelines and an Argument Chart can be found in the Assessments section.)
- Divide the class into three groups: one group represents residents, one group represents farmers, and one group represents conservationists. Have students debate their point of view of wetlands making sure to include both the positive and negative effects for each of their choices.

Graphic Organizers

- ▶ Have students graphically organize, in a way that makes sense to them, the four major types of wetlands and characteristics of each.
- ▶ Have students create a flow chart of the water cycle using the vocabulary plus illustrations of precipitation, condensation, and evaporation.
- Have students graphically organize how they use water each day. Post and discuss in small groups or as a whole class.

Map Skills

- Have students draw a map showing the Prairie Pothole Region of the United States. (A reproducible blank map of the United States and Canada can be found in the Assessments section.)
- Have students locate on a North Dakota map the major wetland areas of North Dakota. (A reproducible blank map of the Major Rivers of North Dakota can be found in the Assessments section.)
- Using a map of the United States and Canada, plot the major migratory routes of waterfowl that pass through North Dakota.

Posters

- Have students design a poster urging people to conserve the wetlands of North Dakota. (A reproducible Poster Board Rubric can be found in the Assessments section.)
- Have students create a poster on the use and conservation of water used in everyday living.
- Have students create a poster depicting the water cycle and its importance to wetland survival.

Small Groups

▶ Have small groups research and share with their group members two human activities and two environmental factors that might interfere with water bird migration. Each group member chooses one area to research and then brings it to the group to share. Each group would then create a means to share its findings with the entire class (e.g., diorama, role-play, poster, etc.).

T-Chart

- Have students list the four types of wetlands on the left side of the T and describe characteristics of each on the right side. (A reproducible blank T-Chart can be found in the Assessments section.)
- ▶ Have students list the Pros of wetland drainage on the left side of the T and Cons on the right.
- On the left side of the T, have students identify three actions that people can take to reduce or prevent damage to wetlands, and on the right side, have them write under what conditions each of these actions would be appropriate. Discuss and share with the class or use this information to write a paper.

Venn Diagram

Using a three-circled Venn Diagram, show the differences and similarities of geese, ducks, and swans. (A reproducible blank three-circled Venn Diagram can be found in the Assessments section.)

Writing Activities

- ▶ Have students keep track of and chart the amount of water they use for one day. Then, have them write a story integrating these facts with possible solutions on how they can conserve water used daily. Encourage creativity and possible humor. Have them share their stories either in small groups or with the entire class.
- ▶ Have students take on the role of newspaper/television reporters who are visiting a wetland. Have them report on three issues involving aquatic animals and aquatic plants.

Prairie Activities

Graphic Organizers

▶ Have students graphically organize in a way that makes sense to them the three major types of grasslands and characteristics of each.

Map Skills

Have students locate on a North Dakota map the major grasslands of North Dakota. (A reproducible blank map of North Dakota can be found in the Assessments section.)

Venn Diagram

- Using a three-circled Venn Diagram, have students write the characteristics of hawks, falcons, and owls in each of the circles. In the connecting circles where each circle connects, have students write the similarities between two of these raptors. In the final center circle, write what all three of these raptors have in common. (A reproducible blank three-circled Venn Diagram can be found in the Assessments section.)
- ▶ Using a three-circled Venn Diagram found in Assessments, have students compare and contrast the Richardson's ground squirrel, the thirteen-lined ground squirrel, and Franklin's ground squirrel—all found on the North Dakota prairies.

Writing Activities

Have students write what it might have been like to come to the open prairies of North Dakota as a Euro-American settler. How might they have reacted to the "sea of grass"? Have them write a story pretending they are a member of a family that settled on the open prairies of North Dakota. Encourage them to describe their feelings, their thoughts, their hardships, and their joys.

Badlands Activities

Debate Ideas

- Have students debate the pros and cons of building a coal-generated power plant close to the Badlands. (Formal Debate Guidelines and an Argument Chart can be found in the Assessments section.)
- ▶ Have students debate whether a cell phone tower should have been placed near Medora and whether it spoils the natural scenic beauty of the Badlands.

Graphic Organizers

- ▶ Have students create a mind map showing the types of grasses, trees, and shrubs found in the Badlands and characteristics of each type.
- ▶ Have students research and graphically organize the animals that are found in the following habitats in the Badlands: native prairie, woody draws, sagebrush flats, caves, rock crevices, and trees.

Map Skills

Have students locate on both a North Dakota and a United States map the location of the North Dakota Badlands. (A reproducible blank map of North Dakota as well as a map of the United States and Canada can be found in the Assessments section.)

Plan A Trip

▶ Have students plan a trip for two days and three nights for one person to the North Dakota Badlands (Medora) from any city in North Dakota. It is their responsibility to compute the mileage and how much it would cost for gas, hotel, meals, and recreation while in Medora. Their goal is to keep the cost under \$500. To aid them in their planning and budgeting, log on to http://www.medora.org/.

Venn Diagram

Using a three-circled Venn Diagram, compare and contrast the characteristics of the North and South Units and the Elkhorn Ranch located in the Theodore Roosevelt National Park. (A reproducible blank three-circled Venn Diagram can be found in the Assessments section.)

A D L A N D S ACTIVITIES

Writing Activities

- Using the site http://community.webshots.com/album/46565168fpSIvS, have students choose one of the numerous photos of the Badlands and write a descriptive paragraph or a poem about the photo. Poetry ideas can be found in the *General Activities* section of this book.
- ▶ Have students write a story using a rattlesnake and a bullsnake as its two main characters. Encourage the students to include factual information throughout the story so the reader will learn about these two reptiles and how they live in the Badlands.

Woodlands Activities

Debate Ideas

Have students debate whether woodlands should or should not be cleared for development of homes. (Formal Debate Guidelines and an Argument Chart can be found in the Assessments section.)

Graphic Organizers

- ▶ Have students create a mind map showing the types of trees found in North Dakota woodlands, showing characteristics of each type.
- Have students graphically show the parts of a forest ecosystem.

Map Skills

Have students locate on a North Dakota map the location of the woodlands found in North Dakota. (A reproducible blank map of North Dakota can be found in the Assessments section.)

Poet "Tree"

- ▶ Have students write poetry following types and examples listed in the *General Activities* section of this **Teacher Resource Guide**.
- Have students draw a tree covering an entire sheet of paper. Within the tree, write adjectives or other words they think of when describing or thinking about their tree.

Venn Diagram

- Using a two-circled Venn Diagram, compare and contrast the deciduous and coniferous trees found in North Dakota. (A reproducible blank two-circled Venn Diagram can be found in the Assessments section.)
- Using a three-circled Venn Diagram, compare and contrast the three types of forest ecosystems found in North Dakota: native forests, rural plantings, and community forests. (A reproducible blank three-circled Venn Diagram can be found in the Assessments section.)

OODLAZDS ACTIVITIES

Webquest

http://www2.lhric.org/kat/BLUE.HTM is a site for a Bluebird webquest in which students work in small groups according to the directions given in the webquest to complete the assignment.

Writing Activities

▶ Have the students take on the role of the trees in the world and then write a story describing in detail how their role as the "lungs" of the world is important to everyone and for everything to survive.

Riparian Areas Activities

Debate Ideas

Have students debate the pros and cons of developing homes and businesses along a river from the viewpoint of the animals, the plants, the watershed, and the people and businesses involved. (Formal Debate Guidelines and an Argument Chart can be found in the Assessments section.)

Drawing/Writing

Using the link http://www.npwrc.usgs.gov/resource/fish/ndfishes/index.htm, have students select a fish found in North Dakota waters to illustrate it and write a story about using the facts found at this site.

Japanese Fish Printing or Gyotaku (guy-oh-ta-koo)

gyo = fish; taku = impression

http://www.enasco.com/artsandcrafts/Printmaking/Gyotaku+%28Fish+Printing%29/ is a site that will assist you in ordering materials (fish replicas, foam brayers, etc.) to do gyotaku. More ordering information on supplies can be found in *General Resources*.

- Materials Needed:
 - Fish replica
 - Black ink, fabric ink, or tempera paint
 - Newspapers
 - Cardboard
 - Paper towels
 - Paper or fabric for printing
 - ► Foam brayer or brushes
- Inking
 - 1. Cover the surface of your work area with newspaper or cardboard.
 - 2. Place fish replica on the newspaper.
 - 3. Squeeze a small amount of ink/paint on a small piece of cardboard.
 - 4. Coat foam brayer with ink/paint and roll ink evenly onto fish replica.
 - 5. Cover any ink/paint on work area with clean newspaper to prevent unwanted ink/paint blotches or specs from getting on your printing paper or fabric. **NOTE:** If using fabric, fabric ink must be used.
- Printing
 - 1. Holding onto the edges of printing paper, place the paper on top of the inked fish and do not move the paper once it is placed on the fish. When using fabric, gently press and roll from top to bottom.

- 2. Place the palm of one hand over the paper/fabric that is covering the fish's belly. Try not to move the hand to prevent smudging. Press as much of the fish as possible to get every part of the fish covered.
- 3. After pressing the entire fish, carefully peel off your paper/fabric.

Map Skills

Have students locate on a North Dakota map all the major rivers in North Dakota. (A reproducible blank map of the Major Rivers of North Dakota can be found in the Assessments section.)

Venn Diagram

Have students choose any two/three North Dakota species of fish found at http://gf.nd.gov/fishing/species.html and have them complete either a twoor three-circled Venn Diagram comparing and contrasting the different fish. (Reproducible blank two- and three-circled Venn Diagrams can be found in the Assessments section.)

Webquest

Using the webquest entitled *The Fresh Water WebQuest* as a guide, have students work in small groups of five to complete a webquest found at http://www.hobart.k12.in.us/jkousen/Biology/freshwater.html.

Writing Activities

- ▶ Have students illustrate, label, and describe in complete sentences one of the following statements that is a part of the definition of riparian areas:
 - ► Green, vegetated areas on each side of streams and rivers
 - Purify water by removing sediments and other contaminants
 - Reduce the risk of flooding and associated damage
 - ► Reduce stream channel and stream bank erosion
 - Increase available water and stream flow duration by holding water in stream banks and aquifers
 - > Support a diversity of plant and wildlife species
 - > Maintain a habitat for healthy fish populations
 - > Provide water, forage, and shade for wildlife and livestock
 - > Create opportunities for people to fish, camp, picnic, etc.
 - Create "green zones" of water-loving vegetation along waterways, streams, rivers, lakes, reservoirs, and springs

General Resources

North Dakota Game and Fish Department

http://gf.nd.gov

Bismarck Office (Headquarters)

100 N. Bismarck Expressway Bismarck, ND 58501-5095 Phone: (701) 328-6300 Fax: (701) 328-6352 E-mail: **ndgf@nd.gov**

Bismarck Game and Fish Lab 816 Airport Road Bismarck, ND 58504-6111

Devils Lake Office 7928 45th Street NE Devils Lake, ND 58301-8501 Phone: (701) 662-3617 Fax: (701) 662-3618

Dickinson Office

225 30th Ave. SW Dickinson, ND 58601-7227 Phone: (701) 227-7431 Fax: (701) 227-7432

Jamestown Office

PO Box 309 (3320 E. Lakeside Road) Jamestown, ND 58402-0309 Phone: (701) 253-6480 Fax: (701) 253-6490 **Bismarck Game and Fish Shop** 3001 E. Main

Bismarck, ND 58501-5095

Lonetree Office 1851 23rd Ave. NE Harvey, ND 58341-9112 Phone: (701) 324-2211 Fax: (701) 324-2214

Riverdale Office

406 Dakota Ave. Riverdale, ND 58565 Phone: (701) 654-7475 Fax: (701) 654-7503

Williston Office

13932 West Front Street Williston, ND 58801-8602 Phone: (701) 774-4320 Fax: (701) 774-4305



RESOURCES

North Dakota Game and Fish Department Publications

The following publications are available free of charge from the North Dakota Game and Fish Department.

- ▶ BIG GAME
 - Aging Antelope: It's All in the Teeth
 - ▶ Aging Elk
 - Preventing Deer Depredation
 - ► How Old is My Deer?

▶ WILDLIFE ENHANCEMENT

- Attracting Bluebirds and Other Cavity Nesting Songbirds in North Dakota
- > Attracting Wildlife To Your Backyard
- > Plans for Building Nest Structures and Songbird Feeders
- Backyard Bird Feeding

▶ WILDLIFE IDENTIFICATION GUIDES

- Raptors of North Dakota
- The Owls of North Dakota
- Reptiles and Amphibians
- ► Bats of North Dakota
- Small Mammals of North Dakota
- > Marshbirds and Shorebirds of North Dakota
- Songbirds of North Dakota
- Sparrows of North Dakota
- > North Dakota's Endangered and Threatened Species
- Upland Game Identification: A Basic Guide for Aging and Sexing the Bird in Your Hand
- Upland Game Birds of North Dakota (available for download at http://gf.nd.gov)
- Mountain Lions in North Dakota
- > Profiles of North Dakota Waterfowl

continued on next page...

▶ HUNTING, FISHING, AND WILDLIFE VIEWING

- A Birding Guide for North Dakota
- Wildlife Management Area Guide (available for download at http://gf.nd.gov)
- *Little Missouri National Grassland Wildlife and Scenic Tour—Southern Route*
- > *PLOTS Guide* (available for download at http://gf.nd.gov)
- > North Dakota Fishing Guide (available for download at http://gf.nd.gov)
- *Fishes of North Dakota*
- There's More Than One Way to Skin a Pike (available for download at http://gf.nd.gov)
- Catch and Release
- Missouri River Boating Access Guide (available for download at http://gf.nd.gov)
- Red River Angler's Guide (available for download at http://gf.nd.gov)
- > Paddlefish—Questions and Answers
- North Dakota Boating Basics
- ► Save Our Lakes

CONSERVATION AND EDUCATION

- Outdoor Wildlife Learning Sites (OWLS) Guidelines for North Dakota Schools and Communities
- Prairie Wildflowers and Grasses of North Dakota
- *Conservation Education Volunteer*

POSTERS AVAILABLE

- Grassland Birds of North Dakota
- ▶ Woodland Birds of North Dakota
- Wetland Birds of North Dakota
- Reptiles and Amphibians of North Dakota
- > Prairie Wildflowers of North Dakota
- > Big Game and Furbearers of North Dakota
- ► Fishes of North Dakota
- Native Fish of the Missouri River

Other Agencies:

Bureau of Land Management

http://www.blm.gov/mt/st/en.html is the site of the U.S. Department of the Interior's Bureau of Land Management. Information exclusive to North Dakota can be found at http://www.blm.gov/mt/st/en/fo/north_dakota_field.html that gives information on public lands and mineral estates in North Dakota.

North Dakota Field Office 99 23rd Ave. W., Suite A Dickinson, ND 58601 (701) 227-7700 Fax: (701) 227-7701

Ducks Unlimited

http://www.ducks.org/conservation/initiative45.aspx

Ducks Unlimited has a motto that states, "Conservation Today, Wetlands for Tomorrow." Information at this site includes conservation, habitat issues, waterfowl biology, and a specific link to North Dakota.

National Wildlife Refuges

http://www.fws.gov/mountain-prairie/refuges/nd/ is a site that shows an interactive map of North Dakota with all its National Wildlife Refuges and their locations.

North Dakota Forest Service

http://www.ndsu.nodak.edu/forestservice/

The motto of the North Dakota Forest Service states, "To care for, protect and improve forest and natural resources to enhance the quality of life for present and future generations." The site has a wealth of information about North Dakota's forest areas.

North Dakota State Land Department

http://www.land.state.nd.us/surface/aerialphotos/aerialhome.htm is a site that gives aerial photographs of school trust lands found in North Dakota. Aerial views list the latitude and longitude of each location, along with County-Township-Range-Section.

Board of University and School Lands North Dakota State Land Dept. 1707 N. 9th St. P.O. Box 5523 Bismarck, ND 58506-5523 (701) 328-2800 Fax: (701) 328-3650

continued on next page...

RUSODRCUS

Northern Prairie Science Center

http://www.npwrc.usgs.gov/

This site provides scientific information on the conservation and management of the nation's biological resources, with an emphasis on the species and ecosystems of the Midwest region of the United States.

River Keepers

http://www.riverkeepers.org/

This site promotes a renewed vision for the Red River of the North through workshops, youth service-learning projects, and advocacy. River Keepers is a non-profit organization established in 1990 to protect and preserve the integrity and natural riparian environment of the Red River of the North.

USDA Forest Service

North Dakota's site is found at http://www.fs.fed.us/r1/dakotaprairie/, and the site has a lot of information on the Sheyenne National Grasslands.

U.S. Fish and Wildlife Service

http://www.fws.gov/mountain-prairie/ is the site for the Mountain-Prairie Region of which North Dakota is a part. National wildlife and wetland refuges are found for North Dakota at http://www.fws.gov/mountain-prairie/refuges/nd/, and each refuge is detailed on a North Dakota map along with links for each refuge.

General Habitat Resources:

Birds

http://www.birds.cornell.edu/AllAboutBirds/BirdGuide/

This site searches for any bird desired. It gives the bird's description, sound, conservation status, other names, cool facts, habitat, food, behavior, and reproduction facts.

http://www.ndparks.com/nature/birding.htm

This site is entitled *Birding in North Dakota*, and it gives locations throughout the state, what types of birds to look for in particular areas, when to look for birds, and how to dress for bird watching.

http://nationalzoo.si.edu/Animals/Birds/ForKids/default.cfm

This site is entitled *Birds for Kids* and includes information on several different birds, offers jigsaw puzzles online on three different types of birds, and much more information.

http://www.enchantedlearning.com/subjects/birds/

All About Birds gives information on migration, diet, nesting, and other information on birds. It is a very informative and interesting site!

http://www.abirdsworld.com/html/kidsnest.html

This site has many opportunities for students to engage in numerous bird activities from e-pals, coloring pages and information on various species of birds, types of owls, birds of North America, and much more.

http://edtech.kennesaw.edu/web/birds.html

This site has numerous live links on anything you want to know about birds. It is an informative site where much can be learned about birds.

Svingen, D. & R. Martin. *Birding North Dakota*. Available through the ND Game and Fish Dept., Bismarck, ND. This colorful and informative book shows the location of all North Dakota's wildlife refuges, state parks, and national parks. The book gives a detailed explanation of where to look for specialty species of birds. In addition, each site on the map gives directions on how to find each location.

Flying Wild: An Educator's Guide to Celebrating Birds. This 2004 activity book compiled by the Council for Environmental Education is a book that focuses on getting middle school students involved in service-learning projects concerning birds and their habitats through a variety of interdisciplinary and interactive activities.

North Dakota's Groundwater

Protecting North Dakota's Groundwater from Pesticide Contamination: What You Need to Know book compiled by the

North Dakota Department of Agriculture 600 East Boulevard Ave., Dept. 602 Bismarck, ND 58505 701-328-2231 Fax: 701-328-4567 E-mail: ndda@state.nd.us http://www.agdepartment.com

continued on next page...

RESODREES

Contact the following agencies for more information on pesticides and groundwater quality:

North Dakota Department of Health Division of Water Quality Bismarck, ND 58506 701-328-5210 Fax: 701-328-5210 http://www.health.state.nd.us/wq

North Dakota State Water Commission

900 East Boulevard Ave. Bismarck, ND 58505-0850 701-328-2750 Fax: 701-328-3696 E-mail: swc@state.nd.us http://www.swc.state.nd.us

North Dakota State University

Extension Service Morrill Hall 315 P.O. Box 5437 Fargo, ND 58501-5437 701-231-8944 Fax: 701-231-8520 E-mail: ext-dir@ndsuext.nodak.edu http://www.ext.nodak.edu/ Pesticide Training and Certification Program, North Dakota State University Extension Service 166 Loftsgard Hall P.O. Box 5051 Fargo, ND 58501-5051 701-231-7180 Fax: 701-231-5907 E-mail: pesticide@ndsuext.nodak.edu http://www.ndsupesticide.org

Environmental Protection Agency Pesticides Team, Water Quality Lead 999 18th Street, Suite 200 Denver, CO 80202-2466 303-312-6395

United States Department of

Agriculture Natural Resources Conservation Service 220 East Rosser Avenue P.O. Box 1458 Bismarck, ND 58502-1458 701-530-2000 http://www.nd.nrcs.usda.gov

Ordering materials and supplies:

- Nasco 1-800-558-9595 or www.eNASCO.com
- Skull International Unlimited—www.skullsunlimited.com
- Acorn Naturalists—Resources for exploring art, nature, and science 1-800-422-8886 or www.acornnaturalists.com
- Nature Watch www.nature-watch.com or 1-800-228-5816
- Nex Art 1-800-739-2782

Outdoor Wildlife Learning Site (OWLS)

http://gf.nd.gov/education/instruction/owls.html

This site gives information on how schools can apply for a grant to create their own Outdoor Wildlife Learning Site where the students can learn about the importance of habitat and conservation of wildlife resources in a hands-on setting. Information on various sites in the state, as well as how to apply, is included at this site.

Project Learning Tree

Project Learning Tree Coordinator North Dakota Forest Service 307 First Street East Bottineau, ND 58318-1100 (701) 228-5422 Fax: (701) 228-5448 http://www2.edutech.nodak.edu/plt/ E-mail: gfauske@plains.nodak.edu

Project Learning Tree is affiliated with the American Forest Service and is a multi-disciplinary environmental education program for educators and students in PreK–grade 12. For additional information, log on to http://www.plt.org/ or http://www.plt.org/cms/pages/21_19_1.html.

A list of 749 children's literature books connected with Project Learning Tree can be found at http://65.109.144.97/curriculum/Literature_(annotated)_list_alph_by_author.doc.

Project WILD Aquatic

http://www.projectwild.org/ProjectWILDK12AquaticCurriculumandActivityGuide.htm

The Project WILD Aquatic K–12 Curriculum and Activity Guide emphasizes aquatic wildlife and aquatic ecosystems. It is organized in topic units, is interdisciplinary, and is based on the Project WILD conceptual framework. For more information about the K–12 curriculum guide of Project WILD Aquatic, contact Project WILD or Council for Environmental Education at 5555 Morningside Drive, Suite 212, Houston, TX, or call (713) 520-1936 or fax (713) 520-8008, or e-mail at info@projectwild.org.

Project WILD (Wildlife In Learning Designs)

www.projectwild.org or www.c-e-e.org

Since its inception in 1983, Project WILD trainers have trained numerous teachers in grades kindergarten through high school on how to implement its conservation and environmental educational activities into the classroom. Project WILD's mission is to provide wildlife-based conservation and environmental education that fosters responsible actions toward wildlife and related natural resources through the use of interdisciplinary activities. For more information about the K–12 curriculum guide of Project WILD, contact Project WILD or Council for Environmental Education at 5555 Morningside Drive, Suite 212, Houston, TX, or call (713) 520-1936 or fax (713) 520-8008, or e-mail at info@projectwild.org or info@c-e-e.org.

WOW! The Wonders of Wetlands: An Educator's Guide

https://sslserver.com/wetland.org/shop/mainpub.shtml?id=pub1 is the site that gives a review for this interdisciplinary wetlands' activity book for grades K-12 written in 1995 by Kesselheim and Slattery. This book includes more than 50 fun and effective learning activities for both indoor and outdoor use. These activities focus on water, soil, and plants and how they relate to wetlands. Check for availability at the ND Game and Fish Department.

Miscellaneous

http://www.enature.com/home/

This site lists more than 5,500 species of mammals, amphibians, reptiles, birds, insects, trees, fish, wildflowers, etc.

http://gf.nd.gov/hunting/

This site has live links to all wildlife and game hunted in North Dakota.

http://gf.nd.gov/fishing/

This site has live links to all types of fish found in North Dakota.

Web Links

Web links and children's literature relating to the habitats of North Dakota are available at **www.NDStudies.org**.

Wetlands Answers

Comprehension/Critical Thinking

This Answer Key includes answers to the Comprehension and Critical Thinking activities located throughout the *Wetlands* Student Text.

To locate answers for the Comprehension and Critical Thinking activities from the *Wetlands* **Student Text**, refer to the footer. The information in the footer will align with the page in the *Wetlands* **Student Text**. For example, the answers for the Comprehension and Critical Thinking activity on page 3 of the *Wetlands* **Student Text** will be indicated as follows:

HABITATS OF NORTH DAKOTA—WETLANDS Copyright © 2008 by the North Dakota Center for Distance Education

Student Text Page

3

B1

Discussion, Vocabulary, and Magic Square

The answers for the discussion, vocabulary, and magic square activities found in this **Teacher Resource Guide** follow the Comprehension and Critical Thinking activity answers.

To locate the answers for activity B1, for example, simply refer to the footer in the Answer Key. Answers for B1 will be indicated as B1.

HABITATS OF NORTH DAKOTA—WETLANDS

- 1. Name three common characteristics of wetlands. water; wetland soil called hydric soil; plants that can live in water
- 2. How were most of the wetlands in North Dakota formed? from the action of glaciers
- 3. Which glacier shaped the surface of almost all of North Dakota? How long ago did it leave the state? Wisconsinan glacier; 12,000 years ago
- 4. The Prairie Pothole Region is known for what? rolling hills and millions of potholes
- 5. Name the seven main states and provinces included in the Prairie Pothole Region.

North Dakota, South Dakota, Minnesota, Iowa, Alberta, Manitoba, Saskatchewan

6. The Prairie Pothole Region produces more what than any other place in the world?

waterfowl

Critical Thinking

1. Describe what you think North Dakota may have looked like if glaciers had not entered the area.

Answers will vary.

1015

- 1. Name the four major types of wetlands. temporary, seasonal, semi-permanent, permanent
- 2. Temporary wetlands provide what primary food supply for migrating birds? aquatic insects
- 3. In what way can most seasonal wetlands be used by farmers? for pasture or hay land
- 4. Name five important functions of semi-permanent wetlands. habitat for wildlife; nesting areas for water birds; cover for broods; nesting places for migrating birds; food sources for birds and other wildlife
- 5. What do many permanent wetlands contain that other wetlands do not?
- 6. What two forms of wetlands do not receive their water from precipitation? How do they get their water? fens and bogs; from groundwater seepage
- 7. Name the three major natural regions of North Dakota. Which region has the fewest wetlands? Why? Red River Valley, Drift Prairie, Missouri Plateau; Red River Valley has the fewest; it is so flat
- 8. What are small lakes called that were formed when a crooked river straightened out? oxbow lakes
- 9. Which natural region has the most wetlands? Drift Prairie

- 10. What is the Drift Prairie sometimes called? Glaciated Plains
- 11. What is the eastern part of the Missouri Plateau called? How was this area formed?

Missouri Coteau; formed by the melting Wisconsinan glacier

12. What part of North Dakota was not shaped by the Wisconsinan glacier? How was this area formed?

Badlands; carved out of the landscape by water erosion from the Little Missouri River and thousands of years of wind erosion

Critical Thinking

1. Explain why a farmer might be taking a risk by planting crops in a dry temporary wetland.

Heavy rains could fill the temporary wetland, and the crops would be flooded.

- 2. Explain why saline wetlands do not have vegetation zones. Salt kills vegetation.
- 3. Explain why the Red River Valley is so flat. Answers may vary. It is the floor of a lakebed. Sediment from the lakebed filled the low places and made the whole area level.

- 1. Name North Dakota's waterfowl. ducks, geese, swans
- 2. What are characteristics of waterfowl? dependant on wetlands, webbed feet, and water-repellent feathers
- 3. What is the migration route through North Dakota called? the Central Flyway
- 4. Name the two main classifications of ducks. dabbling ducks, diving ducks
- 5. Which dabbler is a perching duck? wood duck
- 6. Which type of duck seems awkward walking on land? Why? diving duck; its feet are set back so far on the body
- 7. Which ducks catch fish? mergansers
- 8. How do ducks and geese differ in their eating habits? Ducks almost always feed in the water; geese are land grazers that eat grasses and grains.
- 9. What are the largest waterfowl in the state?
- 10. What law makes it illegal to harm or possess certain birds? the Migratory Bird Treaty Act
- 11. Which bird looks something like a duck except it has a thin, pointed bill and lobed toes? grebe

26

- 12. What law gives special protection to animals that are in danger of becoming extinct? the Endangered Species Act
- 13. Name three songbirds that depend on wetland habitats. yellow-headed blackbird, marsh wren, red-winged blackbird

Critical Thinking

1. North Dakota has a hunting season for sandhill cranes but not for whooping cranes. Why is there no hunting season for whooping cranes?

Answers will vary. Whooping cranes are protected under the Endangered Species Act. At one time, they were almost extinct.

- 1. What class of animals has a tadpole stage with gills and an adult stage with lungs? amphibians
- 2. Which North Dakota tiger is less than 1 foot long? tiger salamander
- 3. What group of animals can be good indicators of environmental pollutants?

amphibians-frogs, salamanders, toads

- 4. What is the most common snake in North Dakota? garter snake
- 5. Name the wetland furbearing mammals in North Dakota. muskrat, mink, beaver, raccoon
- 6. What are three important gamefish of prairie wetlands in North Dakota?

northern pike, perch, walleye

7. What is the state fish of North Dakota? What length and weight can this fish reach?

northern pike; 4 feet in length, over 30 pounds

- 8. To what fish family do largemouth bass belong? sunfish family
- 9. What is the transfer of energy from one species to another called?

the food chain or food web

Critical Thinking

1. People in North Dakota do not eat mink. Explain how a dead mink can help provide food for people.

Answers will vary. It decomposes and goes back into the soil to provide nutrients for plants that people eat.

- 1. Name five reasons North Dakota wetlands are important. support wetland plants, animals, insects; control floods; improve water quality; recharge groundwater; public use
- 2. What function do wetlands have when snow melts and heavy rain falls? they store water
- 3. What is a resource that can be used but does not get used up called?

renewable resource

4. Water seeping into the ground to keep aquifers filled is called what?

recharging groundwater

5. Where does water come from for cities, farms, ranches, and industries?

wells are dug into the water table

6. Name some recreational activities involving wetlands. waterfowl hunting, fishing, trapping, canoeing, bird-watching, wildlife viewing, wetland photography

Critical Thinking

1. Pretend you are a teacher taking your students on a field trip to a wetland. What lessons would you teach them in this "outdoor classroom"?

Answers will vary.

ANA ANA

- 1. What has happened to North Dakota wetlands in the past 100 years? Most of them were taken for what? almost half have been lost; agriculture
- 2. What happens if one part of an ecosystem is destroyed? It has an effect on everything else in that community.
- 3. What problems occur when nutrients and soil are carried to rivers and lakes?

algae bloom, or uncontrolled growth of algae kills aquatic plants and fish

sedimentation which eventually fills lakes with soil leading to shallow water and poor fish habitat

4. Name serious consequences that can occur when wetlands are destroyed or abused.

more flooding, poorer water quality, pollution, decrease in wildlife

- 5. Why was the National Blue Heron Award given to the North Dakota Game and Fish Department? for preserving wetlands
- 6. What is the first step in helping with wetland management and protection?

becoming educated about conserving wetlands

7. What do wetland activities bring into the state each year? millions of dollars

Critical Thinking

1. Explain why the loss of wetlands can threaten some species with extinction.

Answers will vary. Certain species depend on wetlands for their habitats, or food, water, shelter, and space. Without the wetlands, they would not survive.

53

Wetlands Discussion Questions

- 1. Explain how the Wisconsinan glacier changed the landscape of North Dakota.
 - It acted like a giant bulldozer, scraping the land and moving huge amounts of Earth.
- 2. Describe the Prairie Pothole Region. What does it include?
 - rolling hills and millions of potholes; covers about 300,000 square miles
 - includes large parts of Alberta, Saskatchewan, Manitoba, North Dakota, South Dakota, Minnesota, Iowa
- 3. Why is the southwestern part of North Dakota not part of the Prairie Pothole Region?
 - ► Wisconsinan glacier did not cover that area
- 4. Explain the differences between the four major types of wetlands.
 - temporary—usually dry out in early June
 - seasonal—usually dry out in the middle of July; two vegetation zones
 - semi-permanent—generally hold water all year, except during very dry years; three vegetation zones
 - permanent—hold water all year; quite large and deep; four zones
- 5. Explain why broods need wetlands.
 - Wetlands contain certain foods needed by the young birds to grow quickly.

- 6. Explain the difference between fens and bogs.
 - **b** Bogs contain dead plant material (peat); fens do not.
- 7. Explain how the Red River Valley was formed.
 - scraped by glacier; floor of ancient Lake Agassiz
- 8. Explain what oxbow lakes are. In which region of the state are they commonly found?
 - Small lakes formed when a crooked river straightened out, and the U-shaped curves became separated from the river.
 - ► Red River Valley
- 9. Describe the Missouri Coteau.
 - eastern part of Missouri Plateau; hilly; contains larger, deeper, and more permanent wetlands than any other part of the state
- 10. Explain why the Badlands do not contain the types of wetlands found in other parts of the state.
 - ▶ They were not shaped by glaciers, but by water and wind erosion.

Wetlands Wildlife Discussion Questions

- 1. Why are wetlands sometimes called "nurseries of life"?
 - Countless numbers and different kinds of wildlife are raised there.
- 2. Explain what invertebrates are and why they are essential members of the food chain.
 - animals without backbones
 - Millions of waterfowl and shore birds depend on them as a major food source.
- 3. What are waterfowl?
 - wetland birds that may be harvested by hunters
 - dependent on wetlands; have webbed feet and water-repellent feathers
- 4. Explain the difference between dabbling ducks and diving ducks.
 - dabbling ducks—legs centered on the body; nest in grasslands; feed in shallow water or on land; can fly straight up out of the water
 - diving ducks—legs set farther back on the body; nest on floating platforms of vegetation in the water; get their food by diving to the bottom of ponds or lakes; must run across the surface of the water to get started flying
- 5. Describe mergansers.
 - catch fish; bodies much like divers; long, thin bills with rough, tooth-like edges

6. Describe differences between ducks and geese.

- ▶ geese—larger bodies, longer neck and legs than ducks
- Male and female geese have the same coloring; male and female ducks are colored differently from each other.
- ► Geese are land grazers; ducks almost always feed in the water.
- ▶ Goose call is a honk; duck call is a quack.
- ► Geese have more webbing between their toes than ducks.
- Both goose parents care for young; only one duck parent cares for the young.
- **•** Geese mate for life; ducks pick a new mate every year.
- 7. Describe swans.
 - largest waterfowl in the state; eat water plants and use their long necks to reach plants underwater
- 8. Explain why pelicans are not classified as waterfowl.
 - ► They belong to a different family.
- 9. How do cranes and herons fly differently?
 - Cranes fly with necks stretched forward; herons fly with necks in an S-shape.
- 10. What are shore birds?
 - small to medium-sized wetland birds with long legs
- 11. Describe plovers.
 - ▶ shore birds with large eyes, short necks, thick bills
- 12. What is the Endangered Species Act?
 - law that gives special protection to animals that are in danger of becoming extinct
- 13. What are amphibians?
 - cold-blooded animals that lay their eggs either in water or on moist land near water
 - ► have gills and live in water during the tadpole stage

14. Why are aquatic insects so important?

- serve as a major food supply for migrating birds and early-nesting birds
- help keep wetlands clean by eating dead plant and animal material in the water
- filter particles from water which allows sunlight to reach plants on the bottom
- ► Some help control the mosquito population.

15. Explain why muskrats sometimes eat their homes.

The walls of their "huts" are made of cattail roots and other plants. These can serve as a food supply during the winter.

16. Describe the northern pike.

- can be 4 feet long and weigh over 30 pounds
- have a pointed snout and one dorsal fin set near the tail
- yellow-green with horizontal body spots
- ► large, strong jaw with teeth

17. Describe the walleye.

- member of perch family
- olive color with dark blotches on sides; white belly
- ▶ can be 30 inches long and weigh 15 pounds
- ▶ two dorsal fins, separated

18. Describe the yellow perch.

- yellow-green with 6 to 8 dark horizontal bars on body
- ▶ can be 14 inches long and weigh 2 pounds
- ▶ two dorsal fins, separated
- 19. What is a food chain?
 - ▶ a transfer of energy from one species to another
 - begins with plants and cycles through various animal species and back to plants

The Importance of Wetlands Discussion Questions

- 1. Why have the wetlands of North Dakota been called a "national treasure"?
 - A large variety and countless number of plants, animals, and insects depend on wetland environments.
- 2. Explain how wetlands help control floods.
 - Wetlands are natural water storage areas that slowly release the water into the air or drain water into the groundwater table.
 - Wetlands reduce the amount of water that would otherwise quickly drain to rivers and lakes, causing them to flood.
- 3. Explain how wetlands help improve water quality.
 - Pollutants are filtered out of the water by plants which absorb the pollutants.
- 4. What is erosion? Sedimentation? Nutrification?
 - erosion—large amounts of soil are carried from the fields
 - sedimentation—washing of soil from fields into wetlands, making the wetlands more shallow
 - nutrification—nutrients from fertilizers, manure, or soil are carried to wetlands, resulting in algae blooms
- 5. Explain the difference between surface water and groundwater.
 - surface water—water located on the surface of the land in rivers, lakes, and other wetlands
 - ▶ groundwater—water located under the ground in aquifers

- 6. Describe the water cycle.
 - Energy from the sun heats water on Earth; water rises into the air in the form of water vapor; water vapor forms clouds; water from clouds falls back to the earth.
- 7. Explain how wetlands can create more precipitation.
 - ➤ The more water there is to evaporate, the more water will fall back to the earth.
- 8. Describe some public uses for wetlands.
 - recreation—waterfowl hunting, fishing, trapping, swimming, boating, canoeing, bird-watching, wildlife viewing, taking photographs
 - outdoor classrooms—school field trips to wetlands
- 9. Explain what has happened to North Dakota wetlands over the past century.
 - Almost half of the wetlands have been destroyed through agriculture, construction, and other human activities.

10. Explain why protecting wetland ecosystems is necessary.

If one part of an ecosystem is destroyed, everything else in that community is affected.

11. Explain the significance of wetlands.

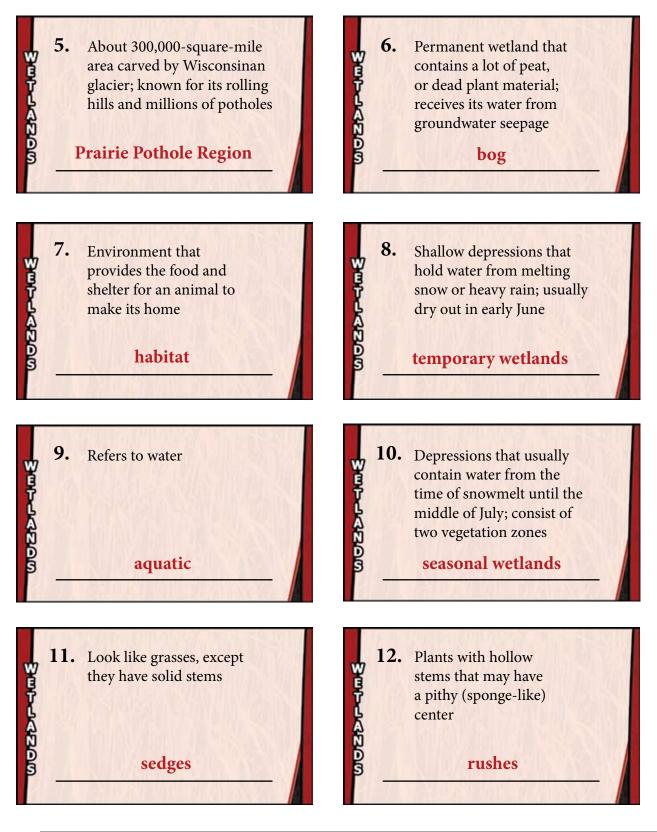
 necessary for flood control, water quality, recharging groundwater, pollution control, public use, and maintaining wildlife populations

Wetlands Vocabulary and Definitions

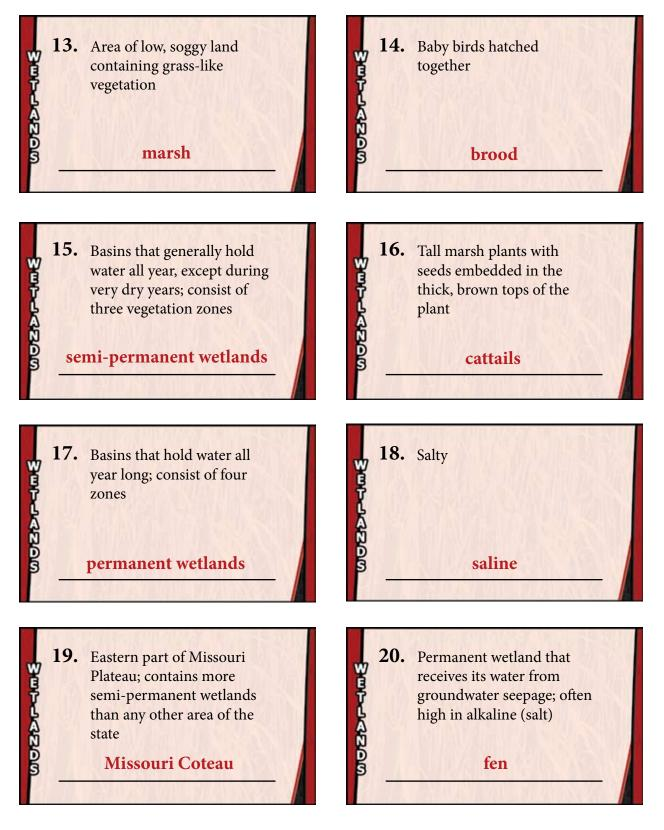
Match each definition with a word from the list. These boxes may be used as game cards or for other methods of review.

□ aquatic □ Missouri Coteau □ sedges □ bog □ semi-permanent □ permanent wetlands □ potholes \Box brood wetlands \Box cattails □ Prairie Pothole □ temporary □ fen Region wetlands □ glacier □ wetland \Box rushes □ habitat \square saline □ Wisconsinan glacier □ seasonal wetlands \square marsh 1. 2. Basin, or low area of Gigantic mass of ice Sep-lazon 30277400 land, that holds water thousands of feet thick wetland glacier 3. 4. Last glacier that moved over Low spots in the ground Sep-14200 North Dakota; covered all of where water collects North Dakota except for the southwest corner Wisconsinan glacier potholes

Wetlands Vocabulary and Definitions

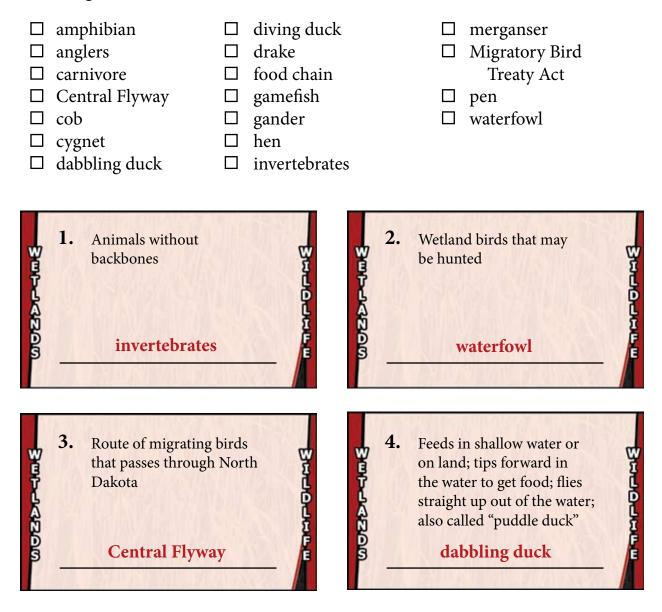


Wetlands Vocabulary and Definitions

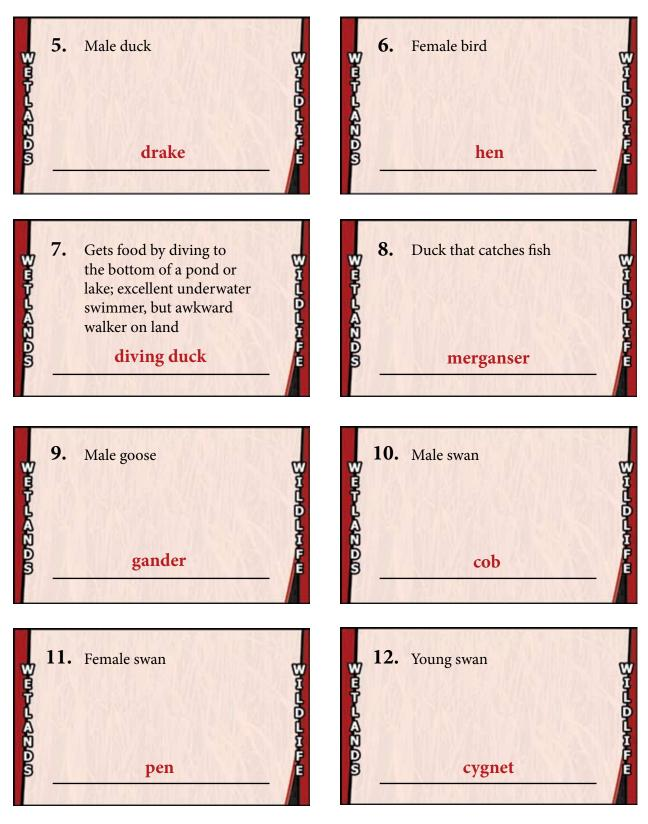


Wetlands Wildlife Vocabulary and Definitions

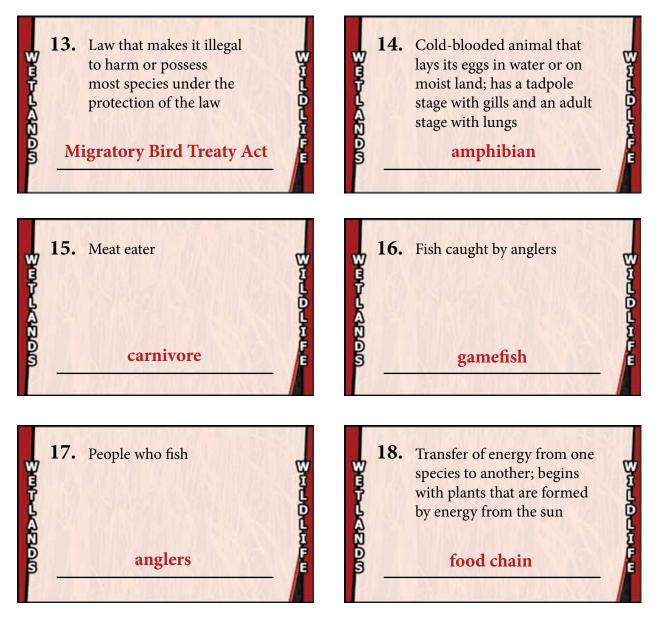
Match each definition with a word from the list. These boxes may be used as game cards or for other methods of review.



Wetlands Wildlife Vocabulary and Definitions

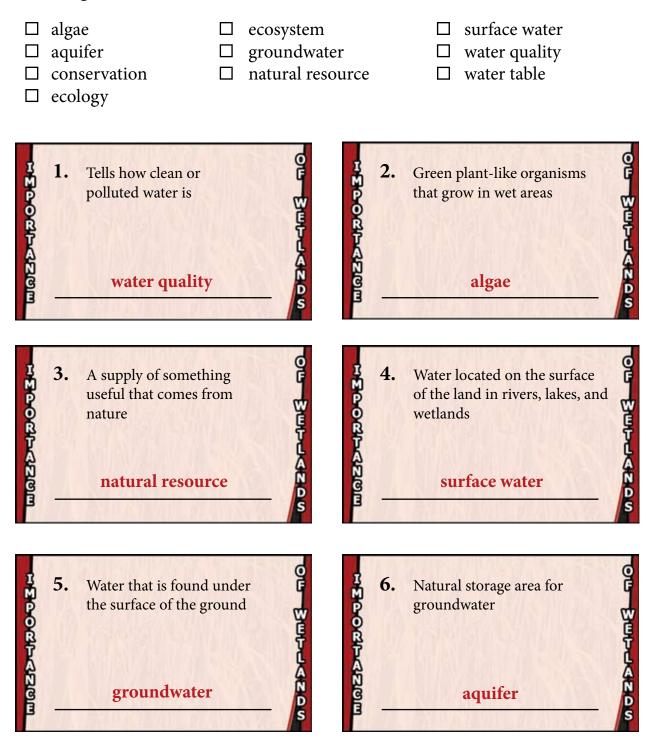


Wetlands Wildlife Vocabulary and Definitions

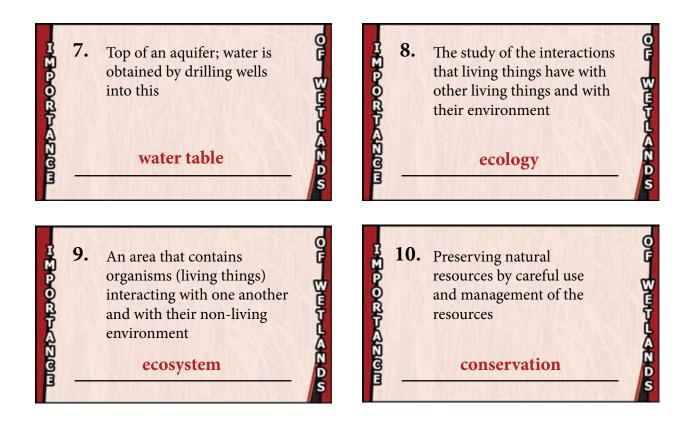


The Importance of Wetlands Vocabulary and Definitions

Match each definition with a word from the list. These boxes may be used as game cards or for other methods of review.



The Importance of Wetlands Vocabulary and Definitions



Wetlands Magic Square Vocabulary

Select the best answer for each of the Wetlands terms from the numbered definitions (on page D2). Place the number in the proper space in the Magic Square Box below. If the total of the numbers is the same across and down, you have found the magic number!

- A. waterfowl
- G. temporary wetlands H. water table

I. wetland

- B. habitatC. potholes
 - tholes
- D. marsh
- E. cattails
- F. aquifer
- J. Central Flyway K. semi-permanent wetlands
- L. Missouri Coteau
- M. seasonal wetlands
- N. permanent wetlands
- O. Prairie Pothole Region
- P. conservation

C <u>16</u>	A _2_	M <u>3</u>	K <u>13</u>
E <u>5</u>	H <u>11</u>	D <u>10</u>	N <u>8</u>
F <u>9</u>	J <u>7</u>	G <u>6</u>	B <u>12</u>
L <u>4</u>	I <u>14</u>	P <u>15</u>	0 _1

Magic Number = 34

Wetlands Matching

Write the letter of the term from Column B that matches the definition in Column A. (Each letter will be used only once.)

		Column A		Column B
J	1.	Water that is found under the surface of the ground	А.	algae
M	2.	These look like grasses, except they have solid	B.	aquatic
L	3.	stems. A term that means "salty"	C.	bog
0	4.	Water that is located on the surface of the land in the form of rivers, lakes, and wetlands	D.	brood
I	5.	Fish caught by anglers	Е.	ecology
K	6.	Plants with hollow stems that may have a sponge-like center	F.	ecosystem
F	7.	0 0	G.	fen
		things) interacting with one another and with their non-living environment	H.	food chain
<u>N</u>	8.	Low spots in the ground where water collects	I.	gamefish
A	9.	A green, plant-like organism that grows in wet areas	J.	groundwater
G	10.	A permanent wetland that receives its water from groundwater seepage and that is often high in alkaline	K.	rushes
С	11.		L.	saline
		peat, or dead plant material, and receives its water from groundwater seepage	М.	sedges
<u> </u>	12.	The study of the interactions that living things have with other living things and their	N.	potholes
		environment	О.	surface water
<u>H</u>	13.	A transfer of energy from one species to another		
	14.	Group of young birds from the same nest		
<u> </u>	15.	A term that refers to "water"		

Prairie Answers

Comprehension/Critical Thinking

This Answer Key includes answers to the Comprehension and Critical Thinking activities located throughout the *Prairie* Student Text.

To locate answers for the Comprehension and Critical Thinking activities from the *Prairie* **Student Text**, refer to the footer. The information in the footer will align with the page in the *Prairie* **Student Text**. For example, the answers for the Comprehension and Critical Thinking activity on page 7 of the *Prairie* **Student Text** will be indicated as follows:

HABITATS OF NORTH DAKOTA—PRAIRIE Copyright © 2008 by the North Dakota Center for Distance Education

Student Text Page

Discussion, Vocabulary, and Magic Square

The answers for the discussion, vocabulary, and magic square activities found in this **Teacher Resource Guide** follow the Comprehension and Critical Thinking activity answers.

To locate the answers for activity B1, for example, simply refer to the footer in the Answer Key. Answers for B1 will be indicated as B1.

HABITATS OF NORTH DAKOTA-PRAIRIE

B1

1. Name the three major natural regions of North Dakota. Where is the Missouri Coteau located? What part of the state was not formed by the Wisconsinan glacier?

Red River Valley, Drift Prairie, Missouri Plateau; eastern part of Missouri Plateau; Badlands

2. Name four conditions that enabled prairie grasses, but not trees and other woody plants, to survive.

low amounts of precipitation; long, cold winters, hot summers, and strong winds; frequent fires; grazing animals

3. What has significantly decreased the populations of groundnesting birds in North Dakota?

the disappearance of native prairie

4. What are the three types of prairies in North Dakota? What determined the type of prairie that developed in each part of the state?

tallgrass prairie, mixed-grass prairie, shortgrass prairie; the amount of precipitation the region receives and the fertility of the soil

Critical Thinking

1. French trappers and explorers used the term "sea of grass" to describe the prairies. What other terms might have been fitting for them to use? Explain.

Answers will vary.

- 1. How much tallgrass prairie was in North Dakota before Euro-Americans came? How much remains? 320,000 acres; less than 300 acres
- 2. How tall do native tallgrass species get? 6 to 7 feet
- 3. How do sod-forming grasses spread? How do bunch grasses spread?

sod-forming send out horizontal stems both above and below the surface of the ground; bunch grasses spread by seeds

4. How was humus built up in the soil? Which region of the state has the most fertile soil?

as grasses and forbs died, they decomposed and returned to the soil; Red River Valley

- 5. What were bonanza farms? gigantic wheat farms that ranged in size from 3,000 acres to over 75,000 acres
- 6. What is one of the most endangered habitat types in the world? Where in North Dakota is most of this habitat type located? tallgrass prairie; Sheyenne National Grassland

Critical Thinking

Student Text Page

1. Why was the tallgrass prairie the first prairie type to be destroyed in North Dakota? It had the most fertile farmland.

1. Name the national grassland that is made up mainly of mixedgrass prairie. Where is it located?

Cedar River National Grassland; Sioux County

2. What is the official state grass of North Dakota? What kind of grass is it?

western wheatgrass; sod-forming grass

- 3. What types of grasses are found in mixed-prairie regions? sod-forming grasses and bunch grasses
- 4. What percent of North Dakota was covered by mixed-prairie grasses before Euro-Americans started breaking up the sod? What percent exists today?

85 percent; 30 percent

15

- 5. What is the main activity on much of North Dakota's mixedgrass prairie today? cattle ranching
- 6. Why was the prairie not overgrazed when herds of bison grazed? The herds never stayed on a piece of prairie very long.
- 7. Name one species of shortgrass. How tall does this species get? How are shortgrass prairies used by ranchers? blue grama; 3 to 7 inches; rangeland for grazing cattle
- 8. What is the largest grassland in the United States? What national attraction is located within this grassland? Little Missouri National Grassland; Theodore Roosevelt National Park

Critical Thinking

1. Explain why national grasslands are so important. Answers will vary. Grasslands are important to preserve existing native prairie, and they are available for all the public to use and enjoy.

1. What features enable forbs to get enough moisture from the prairie?

deep roots, thick leaves

- 2. What is the earliest-blooming spring forb in North Dakota? prairie crocus
- 3. What is the official state flower of North Dakota? Where does it grow? How was it used by Plains Indians? How is it used today? wild prairie rose; along roadsides and in pastures all over the state; as food and as treatment for illnesses; in tea, as vitamin supplements, in air fresheners
- 4. What is the scientific name for purple coneflower? How is it used today?

Echinacea; as a health supplement to prevent colds and to strengthen the immune system

- 5. Which plant is necessary in the life cycle of Monarch butterflies? Why do grazing animals not eat Monarch butterfly caterpillars? showy milkweed; milkweed eaten by the caterpillars makes them taste bad to birds
- 6. Name the three stages in metamorphosis of the Monarch butterfly.

larva, chrysalis, adult

7. How are plants pollinated?

Bees and other insects carry pollen on their legs from plant to plant.

Student Text Page

Critical Thinking

1. For how many years has the wild prairie rose been the official state flower of North Dakota?

Subtract 1907 from the current year.

20

1. Name the largest land animal on the continent of North America.

American bison

- 2. Name the large game animals of North Dakota. elk, white-tailed deer, mule deer, pronghorn
- 3. What makes the red fox look larger than it actually is? long, bushy tail and thick fur coat
- 4. What has sometimes been referred to as a prairie wolf? Why is this a misname?

coyote; coyotes are not wolves

5. What is the first thing that skunks will do when trying to escape predators?

turn around and run away

- 6. Which prairie carnivore is noted for its fierce nature? **badger**
- 7. Name the three types of ground squirrels that live in North Dakota. Which two are curious and stand upright to look around?

Richardson's ground squirrel, thirteen-lined ground squirrel, Franklin's ground squirrel; Richardson's ground squirrel and thirteen-lined ground squirrel

8. Before North Dakota's official nickname was adopted, what was the nickname that was related to an animal? What is the actual name of that animal?

the Flickertail State; Richardson's ground squirrel

- 9. What are the "pockets" on pocket gophers? For what are they used? fur-lined pouches on the outsides of their cheeks; used for carrying seeds and other vegetation to their burrows
- 10. What is unusual about a pocket gopher running in its burrow? It can run backward just as fast as it can run forward.
- 11. How was the white-tailed jackrabbit misnamed? It is not a rabbit but a hare.
- 12. Why do cottontails need to give birth to so many rabbit kittens each year?

Most of the rabbits do not survive.

- 13. How do the coats of both the jackrabbit and weasel change in response to shortened daylight hours during the winter? Their brown coats are replaced by white coats.
- 14. What is the difference between voles and mice? Voles have shorter faces, shorter ears, and shorter tails than mice.

Critical Thinking

1. Are bison more like water buffalo or like goats? Explain. They are more like goats; bison are part of the same family as cattle and goats but are not related to the buffalo family.

Student Text Page

- 1. How are reptiles and amphibians alike? They are both ectotherms.
- 2. What three types of reptiles live in North Dakota? snakes, turtles, and lizards
- 3. How does the smooth green snake camouflage itself? It either freezes or lifts its body up and sways with the grass.
- 4. Which lizard is so shy that it is seldom seen by people? prairie skink
- 5. How can the Great Plains toad be recognized? Which toad has eye pupils that are vertical? by the large, dark, warty spots on its back; plains spadefoot toad
- 6. Why do toads lay their eggs in the water? What happens to most of the tadpoles before they go through metamorphosis? They are amphibians; they die.

Critical Thinking

1. Which would you rather get close to—a skink or a skunk? Explain.

Answers will vary.

1. Name the three species of the grouse family found on the prairie. What is the habitat of each?

greater prairie chicken—tallgrass prairie; sharp-tailed grouse mixed-grass and shortgrass prairies; sage grouse—sage brush

- 2. What adaptations do sharp-tailed grouse have on their bodies that help them adapt to cold, snowy climates? feathers on legs to keep them warm, projections on feet to enable them to walk on top of snow
- 3. Who identified 11 new species of birds in North Dakota in 1843? Which of these birds was not identified again for almost 30 years? What North Dakota feature was named after this naturalist?

John James Audubon; Baird's sparrow; Lake Audubon

4. Which bird looks as if it is wearing a collar? What is a toe with a long, sharp claw called?

chestnut-collared longspur; a spur

- 5. What four types of birds make up the raptors of North Dakota? eagles, hawks, falcons, owls
- 6. Which two hawks are more common on the prairie today than they were 100 years ago? Why?

red-tailed hawk, Swainson's hawk; nest in trees, which were rare on the prairie 100 years ago

7. What three owl species live on the North Dakota prairies? Which are the first to begin nesting in the spring? Which nest underground?

great horned owl, short-eared owl, and burrowing owl; great horned owl; burrowing owl

Critical Thinking

1. If you had a chance to pick the state bird of North Dakota, would you pick the one that was adopted as the state bird, or would you pick a different one? Explain.

Answers will vary.

- 1. Name some recreational activities enjoyed by people on the prairies. hunting, camping, picnicking, bird-watching, viewing wildlife, sight-seeing, taking photographs
- 2. What happened as prairie land was plowed for planting crops? Wildlife habitat was destroyed.
- 3. What are negative consequences of prairies being destroyed or mismanaged?

air pollution, poorer soil and water quality, lower wildlife populations, decrease in the state's economy

- 4. What are the prairie conservation goals? enhancing wildlife habitat, preventing soil erosion, maintaining high-quality grasslands for grazing, restoring prairie, ecosystems to serve the public
 5. What does the Conservation Reserve Program do? What is
- 5. What does the Conservation Reserve Program do? What is happening to this program? How does this affect wildlife? CRP pays farmers for planting grass on land that had been plowed for crop-raising. It is shrinking. Wildlife populations will decline.
- 6. How do people and communities benefit from prairies? clean air, clean water, good soil, income

Critical Thinking

1. Explain why insects are so important to prairie game bird hunters.

Insects are a major part of the food chain for game birds.

2. North Dakota has very little forested land. Explain why the U.S. Forest Service is so important to North Dakota. The U.S. Forest Service is in charge of managing the National Grasslands.

Prairie Discussion Questions

- 1. How was the North Dakota prairie created?
 - ► The Wisconsinan glacier scraped the land and moved huge amounts of earth creating flat and rolling plains on which grassland developed over time.
- 2. Explain how the meaning of the word "prairie" changed from the original French meaning.
 - Prairie" originally meant a grassy clearing in a forest; it now means a large, treeless region covered with grasses and forbs.
- 3. Why did grasslands rather than forests develop in North Dakota?
 - ► The area did not get enough precipitation for forests to develop.
- 4. Explain why grazing animals were important for maintaining healthy grasslands.
 - ▶ They ate the tops off the plants, which resulted in new growth that was thicker and had more nutrients than the old growth.
- 5. Explain the difference between sod-forming grasses and bunch grasses.
 - Sod-forming grasses spread by sending out horizontal stems both above and below the surface of the ground; bunch grasses grow in bunches and are spread by seeds.

- 6. Explain why the soil of the Red River Valley became more and more fertile.
 - ➤ When the grasses and forbs died, they decomposed and returned to the soil, building up more and more humus. Humus makes the soil fertile.
- 7. Describe western wheatgrass.
 - It is a sod-forming grass that reaches a height of 1 to 3 feet. In the spring, it is tender and good for grazing; later in the summer, it becomes tough.
- 8. Explain why mixed-grass prairies did not suffer the almost total destruction that tallgrass prairies suffered.
 - Some of the mixed-grass prairie is on land unsuitable for farming; others are in wetlands that do not dry out long enough for crops to be raised.
- 9. Describe the Little Missouri National Grassland.
 - over 1 million acres of short and medium prairie grasses; largest grassland in the United States; not all connected; both Theodore Roosevelt National Park and White Butte are located within this grassland
- 10. Describe the metamorphosis of a butterfly.
 - egg develops into a larva (caterpillar) that feeds on milkweed leaves; caterpillar enters a chrysalis for about two weeks; butterfly emerges from the chrysalis

Prairie Wildlife Discussion Questions

1. Describe the bison.

- big head with short horns; a hump on its shoulders; shaggy, brown fur with a mane; beard under its chin; long tail with a tuft of hair at the end; bull stands up to 6 feet tall and weighs up to 1 ton; cow stands about 5 feet tall and weighs half a ton
- 2. Explain what happened to the bison.
 - When Euro-Americans began settling on the prairie, bison were slaughtered until they were almost extinct.

3. Name and describe some mammal predators of the prairie.

- red fox—omnivore; strong senses of hearing and smell; long, bushy tail and thick fur coat make it look bigger than it is; young are born in underground dens
- coyote—sometimes called "prairie wolf," but is not a wolf; larger than foxes; diet mostly small mammals, but also eats insects, reptiles, fruit, and carrion
- striped skunk—heavy-bodied with short legs; black body contains two white stripes; mainly nocturnal; runs away from threats but also sprays a strong-smelling fluid when threatened
- American badger—carnivore; short legs and wide, flat body; excellent digger; has underground dens with extensive tunnels; noted for fierce nature
- 4. Explain how pocket gophers got their name.
 - They have fur-lined pockets on the outsides of their cheeks, used for carrying seeds.

- 5. Name and describe the three types of ground squirrels found in North Dakota.
 - Richardson's ground squirrel—diurnal; omnivore; got nickname "flickertail" because the tail constantly flicks; curious and stands upright to check surroundings
 - thirteen-lined ground squirrel—diurnal; most common ground squirrel in the state; has a pattern of dark and light stripes extending down its back; not a gopher, but sometimes misnamed "striped gopher"; curious and stands upright to check surroundings
 - Franklin's ground squirrel larger than other North Dakota ground squirrels; found mainly in tallgrass regions; diurnal; flees to its burrow when it sees something unusual
- 6. Explain how the pocket gopher keeps from getting dirt in its mouth while digging.

▶ It can close its lips behind the teeth.

7. Describe a winter adaptation of both the jackrabbit and the weasel.

b brown coat is replaced by white coat for camouflage in the snow

8. Explain the differences between rabbits and hares.

- rabbits—born hairless and blind; need parents' care for 4 to 5 weeks after birth; have shorter ears and hind legs than hares; weigh up to 4 pounds; live in colonies; usually live in burrows; stay the same color year round; freeze in place or run to burrow when threatened
- hares—born with fur and open eyes; able to move around and feed on their own after birth; long ears and long, powerful hind legs; weigh up to 9½ pounds; live alone; live on the surface of the ground; brownish-gray in summer, white in winter; escape predators by outrunning them

9. Explain how voles are different from mice.

 Voles have shorter faces, shorter ears, and shorter tails than mice.

10. Explain the differences between reptiles and amphibians.

- reptiles—scaly skin; claws on toes; lay eggs on land; young hatch on land and breathe through lungs; live on land; dry skin
- amphibians—smooth skin; no claws; lay eggs in water; young hatch as larvae in water and get oxygen through gills; live part of life in water and part on land; moist skin

11. Describe the metamorphosis of an amphibian.

- Egg that is laid in water develops into a larva (tadpole); tadpole develops into the adult amphibian.
- 12. Name and describe the lizard found on the North Dakota prairie.
 - Prairie skink lives in sandy areas in grasslands in the eastern part of the state; it is so secretive that people seldom see it.
- 13. Explain why the population of greater prairie chickens has dropped so drastically.
 - Tallgrass prairie was destroyed when the land was plowed for farming. Without tallgrass prairie habitat, the greater prairie chicken cannot survive.
- 14. Describe the difference between the way native sharp-tailed grouse and non-native ring-necked pheasants respond to a snowstorm.
 - Sharp-tailed grouse form a snow shelter to stay warm; pheasants stand out in the storm and die from exposure or starvation.

15. Describe the mating dance of the greater prairie chicken.

► Each spring, several males gather on a lek, fluff out their feathers and fan their tails; make a booming sound with air sacs in their necks; strut, bounce, leap, and stomp their feet; voices make a hoot sound that can be heard up to 2½ miles.

16. Name and describe some prairie songbirds.

- Western meadowlark—state bird of North Dakota; perches on fence posts; familiar song that is a sign of spring
- lark bunting—medium-sized sparrow with a large, white patch on its wings; changes its color according to the season; build cup-like nests in the grass
- bobolink—only American bird that has white on its back and a black underside; has a yellow patch on the back of the neck; migrates to southern hemisphere
- horned lark—two small feather tufts that look like horns; black stripes on each side of the head that meet below the eyes; walks or runs rather than hops
- grasshopper sparrow—part of its song sounds like the buzz of a grasshopper; eats mostly grasshoppers and crickets
- chestnut-collared longspur—male has a red band on its neck that looks like a collar; back toe and nail (spur) is about twice as long as front toes

17. Explain how raptors help maintain the balance of nature.

► They control the population of rodents.

18. Describe the American kestrel.

most common falcon on the North Dakota prairies; about the size of a robin; smallest falcon in North America; nests in dead tree cavities; eats grasshoppers, crickets, and mice

The Importance of Prairies Discussion Questions

- 1. How do prairies help prevent air pollution?
 - Living plants trap and remove pollutants, such as toxic chemicals, from the air.
- 2. Explain how prairies help prevent soil erosion.
 - Thick matting of plant roots and surface entanglements of plants hold the soil in place.
- 3. Explain how prairies help keep lakes and other wetlands clean.
 - Prairie grasses prevent soils and nutrients from entering wetlands.
- 4. Explain how bio-accumulation affects raptors and other wildlife high on the food chain.
 - So much chemical accumulates in the bodies of the prey that it can kill raptors and other predators.
- 5. Contrast the North Dakota prairie before the late 1800s with the North Dakota prairies of today.
 - Before the late 1800s—almost all of North Dakota was covered with grasslands.
 - Today—about 80 percent of the prairie is gone; over 95 percent is gone in the Red River Valley.

- 6. Describe the drought period of the 1930s.
 - severe wind erosion—soils on plowed land dried up, became dust, and blew away in "black blizzards"
- 7. Explain why native prairie is still being converted to cropland today.
 - Farm crops bring in so much money that more land is broken up to plant crops.
- 8. Describe the effects of overgrazing.
 - Soil erosion occurs because not enough plants are left to hold down the soil. Exposed soil allows weeds to take over the area.

9. Explain how CRP helps wildlife.

 Grass has been planted on land that was plowed. These grasslands become habitat for wildlife.

10. Explain why prairies are such valuable resources.

habitats and food sources for wildlife; clean air, clean water, good soil; income of millions of dollars each year

Prairie Vocabulary and Definitions

Match each definition with a word from the list. These boxes may be used as game cards or for other methods of review.

- bonanza farms
- □ habitat
- \Box bunch grasses
- □ chrysalis
- □ ecosystem
- \Box elevation
- □ forage
- \Box forbs

- □ humus □ metam
- □ metamorphosis
- \square mixed-grass prairie
- □ native
- □ pollen
- □ pollination

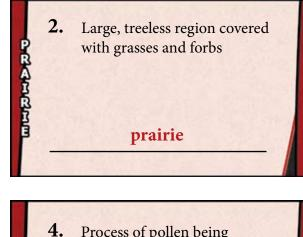
- 🛛 prairie
- \Box sod
- □ sod-forming
 - grasses
- □ tallgrass prairie
- \Box western wheatgrass
- □ Wisconsinan glacier

 Last glacier that moved over North Dakota; covered all of North Dakota except for the southwest corner

Wisconsinan glacier

3. A powder produced by certain plants and must be carried from plant to plant in order for the plant to reproduce

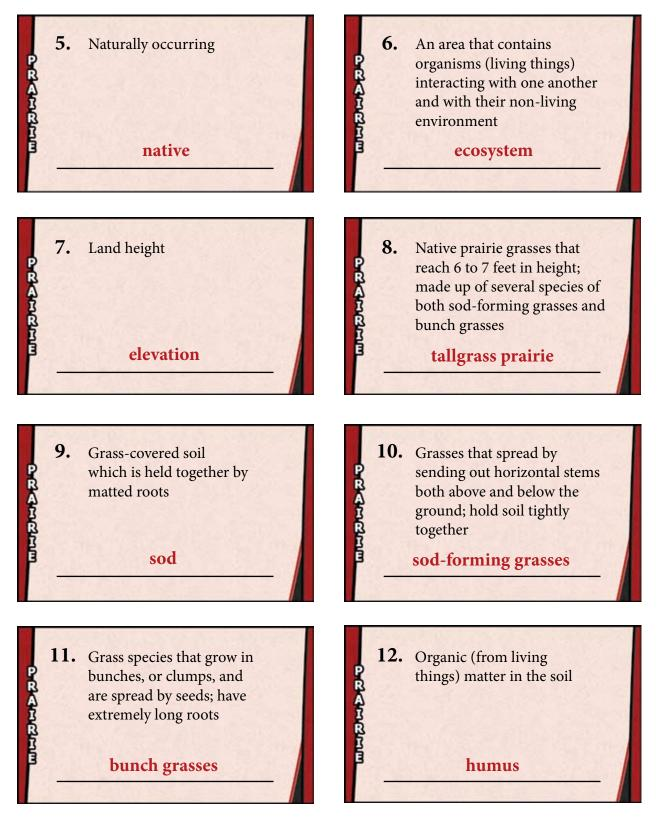
pollen



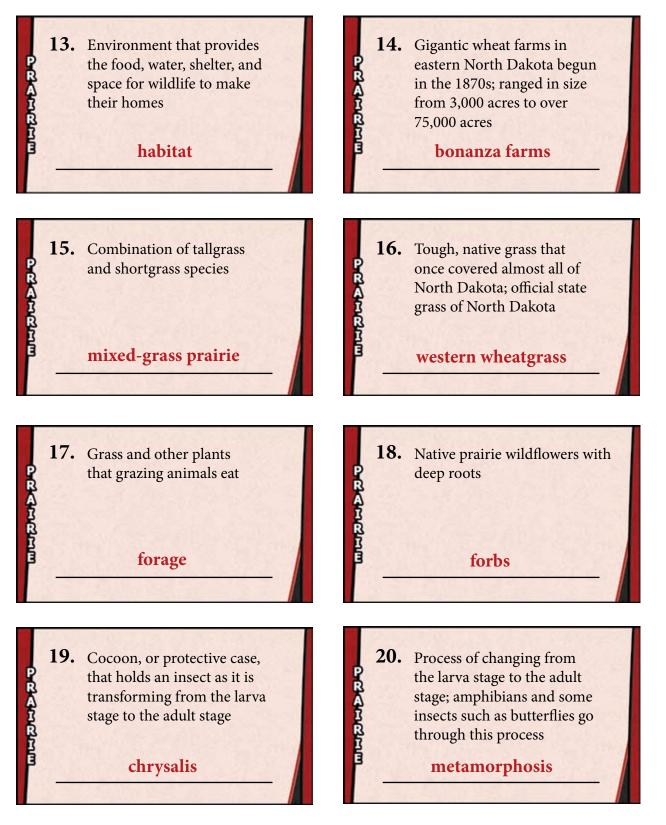
Process of pollen being carried from one flower to another; carried out when pollen sticks to the legs of bees and other insects

pollination

Prairie Vocabulary and Definitions

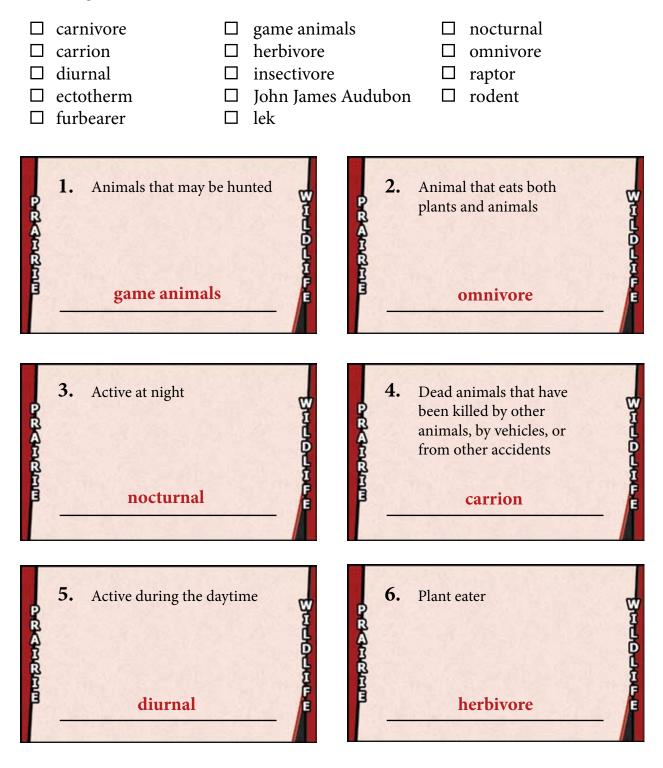


Prairie Vocabulary and Definitions

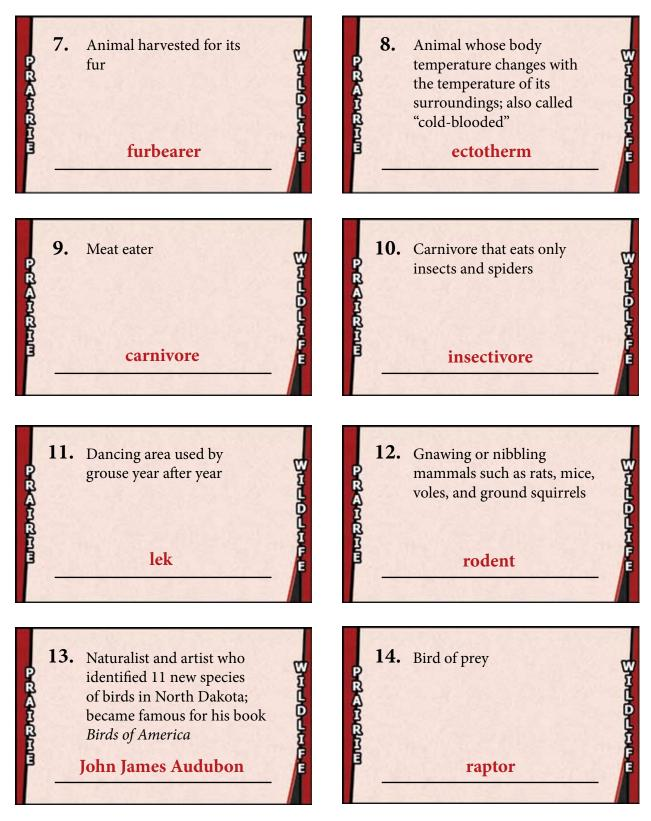


Prairie Wildlife Vocabulary and Definitions

Match each definition with a word from the list. These boxes may be used as game cards or for other methods of review.

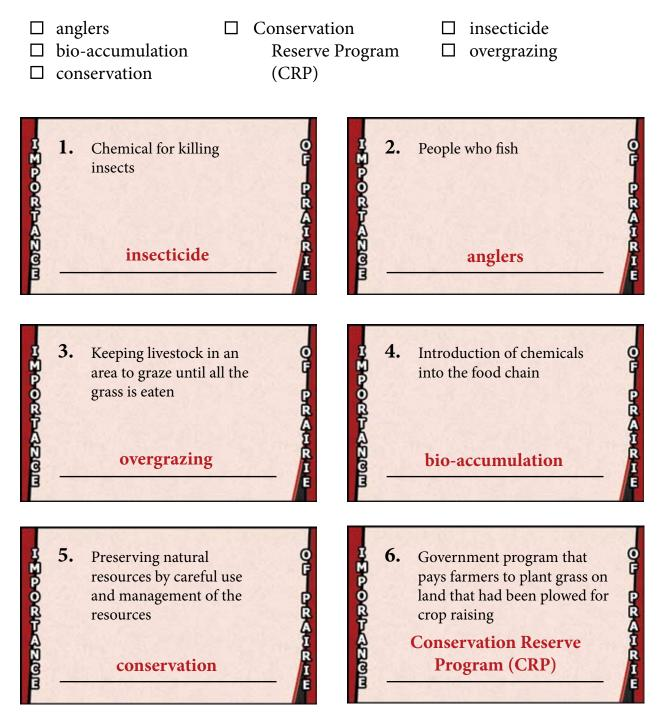


Prairie Wildlife Vocabulary and Definitions



The Importance of Prairies Vocabulary and Definitions

Match each definition with a word from the list. These boxes may be used as game cards or for other methods of review.



Prairie Magic Square Vocabulary

Select the best answer for each of the Prairie terms from the numbered definitions (on page D2). Place the number in the proper space in the Magic Square Box below. If the total of the numbers are the same across and down, you have found the magic number!

A. prairie

- G. metamorphosis
- H. mixed-grass prairie
 - I. forbs
 - J. omnivore
- M. bunch grasses
 - N. nocturnal
 - O. western wheatgrass
 - P. insectivore

р <u>2</u>	E <u>7</u>	L <u>18</u>	M <u>12</u>
A <u>8</u>	C <u>5</u>	I <u>11</u>	N <u>15</u>
G <u>13</u>	B <u>17</u>	K <u>6</u>	F <u>3</u>

Magic Number = <u>39</u>

- C. bio-accumulation D. herbivore
- E. diurnal
- F. overgrazing

B. tallgrass prairie

- K. sod-forming grasses
- L. carnivore



Badlands Answers

Comprehension/Critical Thinking

This Answer Key includes answers to the Comprehension and Critical Thinking activities located throughout the *Badlands* Student Text.

To locate answers for the Comprehension and Critical Thinking activities from the *Badlands* **Student Text**, refer to the footer. The information in the footer will align with the page in the *Badlands* **Student Text**. For example, the answers for the Comprehension and Critical Thinking activity on page 9 of the *Badlands* **Student Text** will be indicated as follows:

HABITATS OF NORTH DAKOTA—BADLANDS Copyright © 2008 by the North Dakota Center for Distance Education

Student Text Page

g

B1

Discussion, Vocabulary, and Magic Square

The answers for the discussion, vocabulary, and magic square activities found in this **Teacher Resource Guide** follow the Comprehension and Critical Thinking activity answers.

To locate the answers for activity B1, for example, simply refer to the footer in the Answer Key. Answers for B1 will be indicated as B1.

HABITATS OF NORTH DAKOTA—BADLANDS

- 1. What is the location of the North Dakota Badlands? along the Little Missouri River in southwestern North Dakota
- 2. What makes up the rugged landscape of North Dakota's Badlands?

hills, cliffs, valleys, gullies, buttes, hoodoos, and other natural features

3. What shaped most of North Dakota's landscape? What part of the state was not shaped by this force?

Wisconsinan glacier; southwestern corner (Badlands)

- 4. What forces created the Badlands? wind and water
- 5. The area of public land in the Badlands is about the same size as what state?

Delaware

6. What national park is located in the Badlands? Name its three units.

Theodore Roosevelt National Park; South Unit, Elkhorn Ranch, North Unit

Critical Thinking

1. French trappers and traders called southwestern North Dakota "bad land to travel across." What other descriptions might have been fitting for them to use? Explain.

Answers will vary.

- 1. What kind of grass can cause injury to animals when it matures? needle and thread grass
- 2. Name some bushes found in woody draws. juneberry, chokecherry, current, American plum
- 3. Which slow-growing tree can reach the age of 300 years? Rocky Mountain juniper
- 4. Which trees need so little water that they can grow on dry hillsides? junipers
- 5. Name the common silver-gray shrub that several wildlife species depend on for food and shelter. sagebrush
- 6. What helps forbs hold moisture in dry conditions? thick leaves (also deep roots)
- 7. What kind of wildlife is necessary for pollination to occur? insects

Critical Thinking

1. Make up a name for each of these forbs and explain why each would be a fitting name: yucca; gumbo lily; coneflower; scarlet globemallow; prickly pear cactus. Answers will vary.

18

- 1. Which game animal prefers steep and open land so that it can watch for predators? bighorn sheep
- 2. How did the pronghorn get its name? from prongs on its horns
- 3. Which mammal got its name because of its large ears? mule deer
- 4. What were the "barking squirrels" that Lewis and Clark wrote about?

prairie dogs

- 5. Which rodent's name comes from a word meaning "thorny pig"? What are the young called? porcupine; porcupette
- 6. What is the most common wildcat on the continent? **bobcat**
- 7. Which rodent is sometimes called a "pack rat"? bushy-tailed woodrat

Critical Thinking

1. The pronghorn is the fastest animal in North America, but the cheetah is considered the fastest animal in the world. Nevertheless, a pronghorn would beat a cheetah in a two-mile race. Explain. A cheetah can run fast for only a short distance before it gets tired; a pronghorn can run fast for long distances without getting tired.

- 1. How are reptiles and amphibians alike? They are both ectotherms (cold-blooded).
- 2. What is the only venomous snake in North Dakota? prairie rattlesnake
- 3. What can a snake do with its jaws? Why? unhinge them; so it can swallow prey larger than its mouth opening
- 4. How does the bullsnake kill its prey? squeezes it until it cannot breathe
- 5. Which snake moves very fast? racer
- 6. Which lizard lives in areas that have sagebrush and large patches of bare ground?

northern sagebrush lizard

7. What two defense mechanisms does the short-horned lizard use?

inflates body, squirts blood from its eyes

8. Which toad has vertical eye pupils? plains spadefoot toad

Critical Thinking

1. Explain why more reptiles than amphibians live in the Badlands. The Badlands area is dry. Amphibians need water in which to hatch and to live as tadpoles.

45

Student Text Page

- 1. Name the two species of grouse that live in the Badlands. Which species is found only in the southwestern part of the state? sage grouse and sharp-tailed grouse; sage grouse
- 2. What is the largest sandpiper in North Dakota? long-billed curlew
- 3. After the rock wren builds its nest, what else does it build? rock walkway to the nest
- 4. How long does it sometimes take for a black-billed magpie pair to build a nest? six weeks
- 5. What makes it possible for eagles to soar for a long time without flapping their wings? a long wingspan
- 6. Who may legally possess eagle feathers? members of American Indian tribes
- 7. Which raptor can fly at speeds up to 45 miles per hour? Which can dive at speeds of more than 100 miles per hour? prairie falcon; golden eagle

Critical Thinking

1. Explain how the population of burrowing owls is related to the population of prairie dogs.

If the prairie dog population is up, more burrows are available for burrowing owls to nest, so the burrowing owl population will be up. The reverse is also true.

- 1. What is the second largest industry in North Dakota? What is the number one tourist destination in the state? tourism; Medora
- 2. What does the Maah Daah Hey Trail connect? the South Unit and North Unit of Theodore Roosevelt National Park
- 3. What is the greatest threat to the Badlands ecosystem? habitat destruction
- 4. When the prairie dog population in the Badlands declined, what mammal was extirpated from the state? black-footed ferret
- 5. What are the keys to saving fragile ecosystems? conservation and wise management
- 6. Whose responsibility is it to help care for public land? each person's
- 7. Which U.S. President lived in the Badlands? When did he become President? Theodore Roosevelt; 1901

Critical Thinking

1. What can you as an individual do to help save the Badlands? Answers will vary.

64

Badlands Discussion Questions

- 1. Describe the size and location of the Badlands.
 - ▶ about 20 miles wide; 150 miles long
 - extend from South Dakota border to Lake Sakakawea
- 2. Explain how the Badlands were formed.
 - Over thousands of years, the fast-moving Little Missouri River, along with wind, eroded the land.
- 3. Explain how clinker formed.
 - ▶ Lignite coal that burned underground formed this red rock.
- 4. Explain why Theodore Roosevelt became interested in conservation.
 - He had lived in the Badlands and wanted to preserve wilderness places for future generations to enjoy.
- 5. Describe the size, location, and division of Theodore Roosevelt National Park.
 - covers over 110 square miles, or 70,000 acres
 - Iocated in the Little Missouri Grassland in the Badlands
 - divided into the South Unit near Medora, the North Unit near Watford City, and the Elkhorn Ranch located between the South and North Units
- 6. Explain why the Badlands was not broken up for farming as the rest of the state was.
 - ▶ The land is steep, rugged, and not suitable for farming.
- 7. Explain why bunch grasses grow so well in shortgrass prairies.
 - They have extremely long roots that stretch downward many feet to reach moisture deep underground.

- 8. Name and describe two shortgrass species found in the Badlands.
 - little bluestem—stems get tough when mature; seeds are eaten by birds; plants turn reddish-brown in the fall
 - needle and thread—sharp-pointed seed stalks, and long, twisted, thread-like strands that branch out from the stalks; tender in the spring, but needles get sharp when the plant matures
- 9. Name and describe some shrubs found in the Badlands.
 - sagebrush—silver-gray bush with a strong, spicy smell and bitter taste
 - winter fat—silvery color early in spring; turns orange-brown when it matures; upper part of stem has many tiny, white flowers
 - rabbitbrush—looks similar to sagebrush; pleasant scent; during late summer and early fall is covered with small yellow flowers
 - buckbrush—forms thickets that provide good cover for wildlife; plants are about 4 feet tall; red berries
 - buffaloberry—forms thickets; tall, thorny shrub; has berries that birds eat
 - juneberry—tall shrub that grows in woody draws; needs adequate moisture to produce fruit; green berries turn red and then purple

10. Name and describe some Badlands forbs.

- yucca—stems arranged in clumps of spikes; pollinated only by yucca moth
- gumbo lily—opens in the evening and is pollinated by nightflying insects; flowers are white but turn pink or rose-colored when mature
- yellow coneflower—yellow petals that droop downward around a tall, brown center cone
- scarlet globemallow—leafy spikes with four to six red flowers on each spike; deep rooted; can withstand very dry conditions
- prickly pear cactus—pads covered with sharp, needle-like spines; red fleshy fruit eaten by birds

Badlands Wildlife Discussion Questions

- 1. Explain what happened to bighorn sheep in the Badlands and what was done 50 years later.
 - Sport hunters killed great numbers, and diseases from domestic sheep killed many.
 - Bighorn sheep were brought from British Columbia and released into the Badlands.

2. Describe the pronghorn.

 about 3 feet tall; weighs 110 to 120 pounds; runs up to 60 miles per hour; crawls under fences rather than jumping over; buck has pronged horns that curve up and back; doe has shorter horns that are barely visible; lives in herds

3. Explain why prairie dogs are so important.

They serve as a food source for many animals; their burrows are used as nest sites by several animals.

4. Explain how a porcupine defends itself.

raises its quills, turns its back on the attacker, and remains motionless

5. Describe the courtship display of the cottontail rabbit.

- The male chases the female until she turns around and boxes at him; they leap about 2 feet into the air over each other and near each other.
- 6. Name and describe the felines of the Badlands.
 - bobcat—long-legged with big paws; stands about 18 inches tall; weighs from 20 to 30 pounds; round eye pupils; tufts of fur on its ears; has a short tail
 - mountain lion—stands 2 to 3 feet tall; about 8 feet long; weighs from 100 to 150 pounds; runs up to 35 miles per hour

7. Name and describe Badlands rodents.

- bushy-tailed woodrat—about 14 inches long; weighs over half a pound; collect objects to store in the nest
- Ord's kangaroo rat—very large back legs and feet; long tail; hops on its back feet like a kangaroo
- sagebrush vole—about 4½ to 5 inches long; eats sagebrush; does not store food
- 8. Explain how voles are different from mice.
 - Voles have shorter faces, shorter ears, and shorter tails than mice.
- 9. Describe some basic differences between reptiles and amphibians.
 - reptiles—dry, scaly skin; claws on their toes; young breathe through lungs
 - amphibians—smooth, moist skin; no claws; young hatch in water and go through metamorphosis; live part of life in water, part on land
- 10. Name and describe the reptiles found in the Badlands.
 - prairie rattlesnake—about 3 feet long; venomous; rattles on its tail; vertical eye pupil
 - bullsnake—about 5 feet long; slender body; pointed tail; constrictor
 - racer—highly active, fast-moving; slithers up to 4 miles per hour; diurnal; swallows prey alive
 - northern sagebrush lizard—small, narrow body with overlapping scales; size is less than 1 inch to 2½ inches; basks in the sun during the day; diurnal
 - short-horned lizard—flat body and short legs; pointed scales; spiky scales on the head; able to inflate its body and squirt blood from its eyes

11. Name and describe amphibians of the Badlands.

- Woodhouse's toad—grows up to 4 inches in length; travels by short hops; mainly nocturnal; toxin in skin that tastes bad
- plains spadefoot toad—lives in loose or sandy soils; digs deep burrows by using its digging spade, or spur; vertical eye pupils
- Great Plains toad—lives in sagebrush and shortgrass prairies; large, dark, warty spots on its back

12. Describe sage grouse.

largest grouse species in North Dakota; top and sides are brown, gray, and black with black undersides; males have spiked tail feathers that open into a fan; feed on sage leaves most of the year

13. Describe the adaptations sharp-tailed grouse have for the North Dakota's climate.

legs are covered with feathers; small projections on feet that allow them to walk on top of snow; form a snow shelter to keep warm during snowstorms

14. Name and describe some Badlands songbirds.

- yellow-breasted chat—measures 6 to 7 inches in length; olivecolored upperparts; bright yellow chest
- mountain bluebird—sky-blue feathers; only the female builds the nest
- rock wren—medium-sized songbird; lives in cavities in rocky locations; builds a rock walkway to the nest
- western kingbird—medium-sized songbird; grayish-olive upperparts with white outer tail feathers; undersides bright yellow

 black-billed magpie—large black songbird with a very long tail; builds a very large dome-shaped nest; often picks ticks off large mammals

- 15. How do western kingbird parents teach their young to hunt?
 - by bringing wounded insects back to the nest for the young to chase
- 16. Explain how raptors help maintain the balance of nature.
 They control the population of rodents.
- 17. Describe the nests of golden eagles.
 - measure 8 to 10 feet across and 3 to 4 feet deep; built on cliffs or high in trees
- 18. Explain why the population of burrowing owls dropped significantly.

► Loss of prairie habitat and prairie dog towns where they nest

The Importance of the Badlands Discussion Questions

- 1. Describe the Maah Daah Hey Trail.
 - connects South and North Units of Theodore Roosevelt National Park; allows mountain bikers, hikers, and horseback riders to see and enjoy the Badlands
- 2. Explain how soil erosion can occur.
 - When native plants are gone, the roots no longer hold the soil in place. Exposed soil may wash away or blow away.
- 3. Explain why sagebrush ecosystems are in danger.
 - Sagebrush is sometimes burned, dug up, pulled out with chains, or sprayed with herbicides.
- 4. Describe what happens when new roads are built in the Badlands.
 - The roads cut through primitive areas, break up habitats, and increase traffic into areas, all which can have negative impacts on wildlife.
- 5. Explain what may happen if bighorn sheep are disturbed.
 - ▶ They may abandon their lambs.

Match each definition with a word from the list. These boxes may be used as game cards or for other methods of review.

- \Box acre
- □ Badlands
- \Box browsing
- □ bunchgrasses □ butte
- \Box clinker
- \Box coal

MUZEPPOD

040-420m

- \Box coniferous trees
- \Box conservation
- \Box deciduous trees
- \Box erosion

- \Box forage
- forbs
- □ fossil
- \Box fossil fuels
- □ habitat
- \Box hoodoo
- \Box lignite
- \Box national park
- \square native
- □ natural resource
- \Box petrified wood

- □ pollen
- □ pollination
- □ sedimentary rocks
- \Box sediments
- □ shortgrasses
- □ succulent
- \Box the public
- \Box vegetation

Flat-topped, very steep

hill with flat sides

- □ Wisconsinan glacier
- \Box woody draws

1. Area of southwestern North Dakota having colorful, rugged land features; carved by wind and water erosion thousands of years ago

Badlands

3. Tall, thin pillar of rock with a capstone, or flat rock, on top

hoodoo

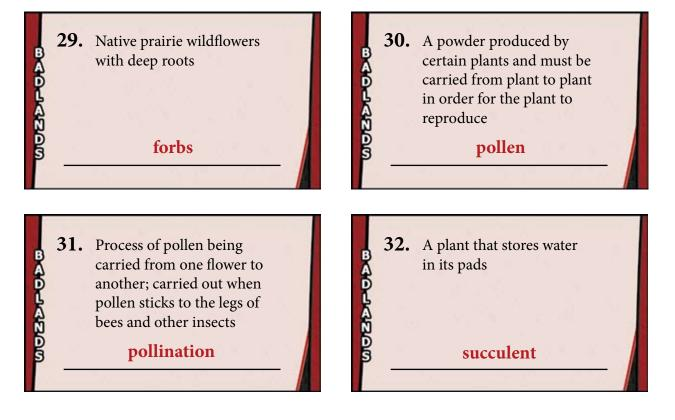
- 4. Last glacier that moved over North Dakota; covered all of North Dakota except for the southwest corner
- butte Wisconsinan glacier

2.







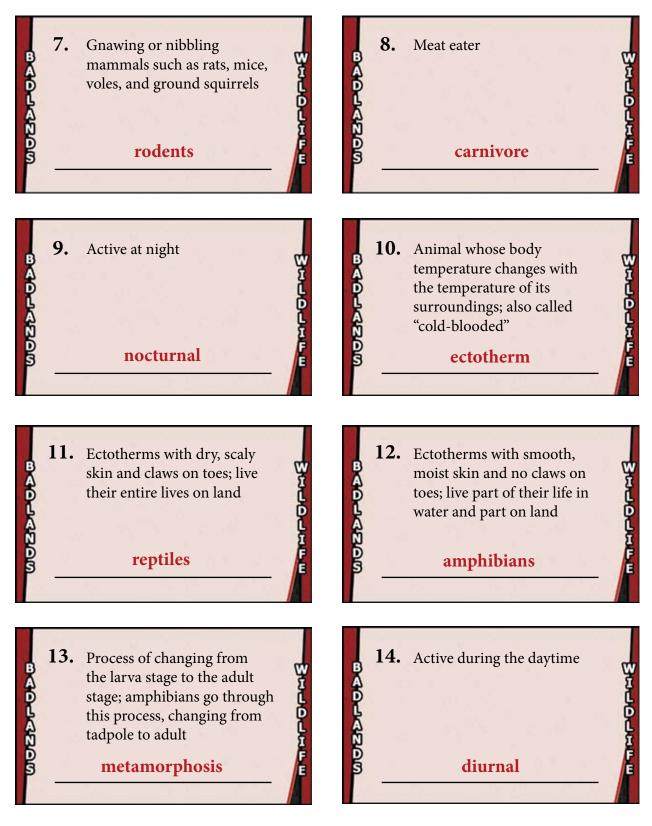


Badlands Wildlife Vocabulary and Definitions

Match each definition with a word from the list. These boxes may be used as game cards or for other methods of review.

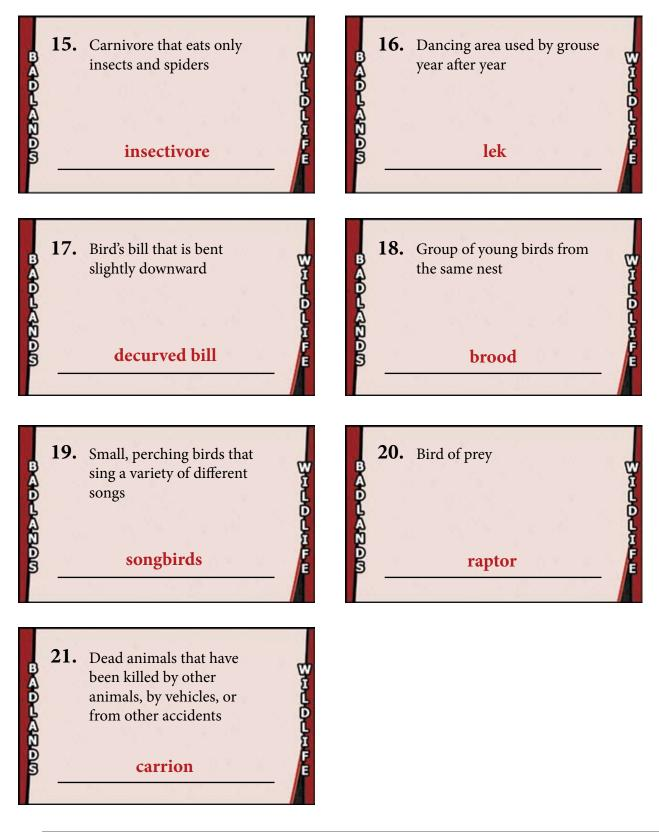


Badlands Wildlife Vocabulary and Definitions



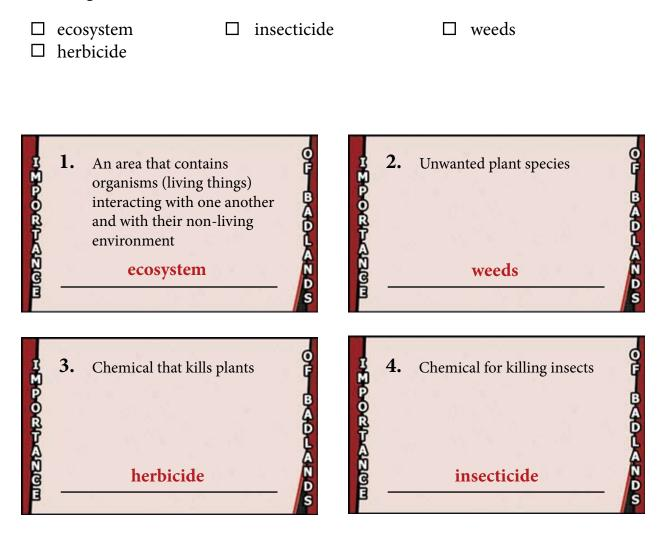
HABITATS OF NORTH DAKOTA—BADLANDS

Badlands Wildlife Vocabulary and Definitions



The Importance of the Badlands Vocabulary and Definitions

Match each definition with a word from the list. These boxes may be used as game cards or for other methods of review.



Badlands Magic Square Vocabulary

Select the best answer for each of the Badlands terms from the numbered definitions (on page D2). Place the number in the proper space in the Magic Square Box below. If the total of the numbers is the same across and down, you have found the magic number!

A. butte

- D. coniferous treesE. deciduous trees
- G. fossil fuels

B. clinkerC. coal

F. fossil

H. hoodooI. petrified wood

E <u>7</u>	I <u>11</u>	D <u>8</u>
F <u>10</u>	B <u>12</u>	A <u>4</u>
H _9_	C <u>3</u>	G <u>14</u>

Magic Number = 26

Woodlands Answers

Comprehension/Critical Thinking

This Answer Key includes answers to the Comprehension and Critical Thinking activities located throughout the *Woodlands* Student Text.

To locate answers for the Comprehension and Critical Thinking activities from the *Woodlands* Student Text, refer to the footer. The information in the footer will align with the page in the *Woodlands* Student Text. For example, the answers for the Comprehension and Critical Thinking activity on page 11 of the *Woodlands* Student Text will be indicated as follows:

HABITATS OF NORTH DAKOTA—WOODLANDS Copyright © 2008 by the North Dakota Center for Distance Education

Student Text Page

Discussion, Vocabulary, and Magic Square

The answers for the discussion, vocabulary, and magic square activities found in this **Teacher Resource Guide** follow the Comprehension and Critical Thinking activity answers.

To locate the answers for activity B1, for example, simply refer to the footer in the Answer Key. Answers for B1 will be indicated as B1.

HABITATS OF NORTH DAKOTA—WOODLANDS

B1

11

1. How much of North Dakota is woodlands? almost 2 percent, or about 700,000 acres

- 2. What are the three layers of a forest? canopy, understory, forest floor
- 3. Trees are divided into what two groups? Give another name for each group.

Comprehension

deciduous—hardwoods coniferous—softwoods, evergreens, Christmas trees

- 4. Name the three types of forest ecosystems in North Dakota. native forests, rural plantings, and community forests
- 5. Name the three major kinds of native forests in North Dakota. lowland deciduous forests, upland deciduous forests, western coniferous forests
- 6. What species of trees make up most of the lowland deciduous forests of the eastern and central part of the state? American elm and green ash
- 7. What is the dominant tree of the lowland deciduous forests in the western part of the state? Which two river bottomlands are dominated by these trees?

cottonwood; Missouri River and Little Missouri River

- 8. What is the location of the largest upland deciduous forest in the western part of the state? What are its dominant trees? Killdeer Mountains; aspen and bur oak
- 9. What tree was dominant in the Turtle Mountains before 1886? After 1886? What event triggered this change? bur oak; aspen; forest fire
- 10. Where in the state are western coniferous forests located? Badlands

Critical Thinking

1. If you were a bird, in which layer of the forest would you like to live? Explain.

Answers will vary.

- 1. Which U.S. government program gave free land to settlers who planted trees? Timber Culture Act
- 2. What is a fence of trees designed to break the force of the wind called? windbreak
- 3. What are rows of trees that block the snow called? living snow fences
- 4. What was the most common tree planted in towns by the early settlers? How was it recognized in 1947? American elm; became the state tree of North Dakota
- 5. Name woodland plants. trees, shrubs, vines, grasses, forbs, and non-flowering plants
- 6. Name common woodland shrubs in North Dakota. Which one is the state fruit? juneberry, chokecherry, buffaloberry, wild plum; chokecherry
- 7. Name the types of herbaceous plants of the woodlands. grasses, forbs, and non-flowering plants

Critical Thinking

1. How would your hometown be different if it had no trees? Explain.

Answers will vary.

THE THE PART OF 1. Which two North Dakota big game species use woodlands as their primary habitat? Which is the largest member of the deer family?

moose and white-tailed deer; moose

2. Where is some of the best habitat for snowshoe hare in North Dakota?

aspen forests of the Turtle Mountains

- 3. Which rodent's name comes from a word meaning "thorny pig"? What are the young called? porcupine; porcupettes
- Name the three species of tree squirrels in North Dakota. 4. Which one spends most of its life in trees? Which is the smallest?

fox squirrel, gray squirrel, red squirrel; gray squirrel; red squirrel

5. What feature do squirrels, chipmunks, and white-footed mice have for carrying food?

pouches inside their mouths

- Name the only mammal that is able to truly fly. Which species is **6**. the most common in North Dakota? What is the system called that these animals use to locate prey by sound waves? bat; little brown bat; echolocation
- 7. Which amphibian lives high in trees? What adaptation does it have on its feet?

gray tree frog; large, sticky toe pads for clinging to smooth branches

Critical Thinking

Explain why people should be happy if bats live in their 1. neighborhood.

Answers may vary. Bats can help keep the mosquito population down.

33

- 1. How did ruffed grouse get their name? from the ruff (collar-like band of feathers) around their necks
- 2. What is the largest game bird in North Dakota? Where does it spend the day? The night?
 - wild turkey; forest floor; tops of trees
- 3. What two adaptations do woodpeckers have? strong, stiff tail to use as a brace; long, barbed tongue to pull insects from tiny places
- 4. Name some songbirds that build their nests in tree cavities. bluebirds, black-capped chickadees, white-breasted nuthatches, tree swallows
- 5. For what are members of the thrush family noted? Name some members of this family. their singing ability; bluebirds, robins
- 6. What role do raptors play in maintaining the balance of nature? control the population of rodents
- 7. How did the great horned owl get its name? from the tufts of feathers that look like horns

Critical Thinking

1. Explain why wild turkeys can fly almost 60 miles per hour, but domestic (farm) turkeys can barely fly at all.

Answers may vary. Domestic turkeys have been developed to be very heavy. Their wings cannot support their weight.

- TT IN INT IN With what body organ have trees been compared? Why? 1. Lungs; they exchange the gases (oxygen and carbon dioxide), which are necessary for life.
- How do leaves filter the air we breathe? 2. They remove dust, other particles, and pollutants from the air.
- 3. What is the greatest threat to the woodlands ecosystem? habitat destruction
- 4. Name some natural weather disturbances that can damage or destroy trees.

ice storms, wind storms, drought, flooding

- What happens to trees if they are defoliated repeatedly? 5. They get weak and may die.
- 6. Name two insects that attack conifers. yellow-headed spruce sawfly, spider mite
- 7. What disease threatens our state tree? How is it passed from tree to tree?

Dutch elm disease; carried by elm bark beetle

- 8. What changed the Turtle Mountain forest ecosystem in 1886? forest fire
- 9. Where did the early Euro-American settlers get trees to plant on the prairie?

They brought seeds along with them or transplanted seedlings from riverbanks.

10. Where was the State School of Forestry established? Why? Bottineau; it was so close to the largest forest in the state

Student Text Page

55

- 11. What was the project that encouraged the planting of 100 million trees in North Dakota? In what year was it started? Centennial Tree Program; 1989
- 12. How many tree nurseries are owned by the state of North Dakota? Where are they located? three; Bismarck, Oakes, Towner
- 13. How many forests are owned by the state of North Dakota? What are they?

five; Turtle Mountain State Forest, Mouse River State Forest, Tetrault Wood State Forest, Sheyenne State Forest, Homen State Forest

14. Where is the only true waterfall in North Dakota located? Sheyenne State Forest

Critical Thinking

1. If you were to spend time in a forest, what would you like to do there? Explain.

Answers will vary.

2. Pretend that you are in charge of setting up a conservation project for your community. What will your project be, and how will you organize it?

Answers will vary.

Woodlands Discussion Questions

- 1. Name and describe the three layers of a forest.
 - canopy—roof formed by crowns of dominant and medium-sized trees
 - ▶ understory—smaller trees, shrubs, and saplings
 - floor—ground-level; made up of fallen leaves, branches, dead trees, and other plant litter
- 2. Explain how the woodland seems to come to life each spring.
 - one layer at a time, beginning with the forest floor; followed by the understory; followed by the canopy
- 3. Explain the difference between deciduous and coniferous trees.
 - Deciduous trees (hardwoods) lose their leaves each fall; they have larger, wider leaves, more branches, and rounder crowns than coniferous trees.
 - Coniferous trees (softwoods) stay green all year; they have narrow, sharp needles instead of leaves and narrow crowns.
- 4. Explain where North Dakota's lowland deciduous forests are located.
 - along the Red and Sheyenne Rivers and their tributaries, along the James River, along the Mouse and Des Lacs Rivers, and along the Missouri and Little Missouri Rivers
- 5. Explain why American elm trees did well in North Dakota for so many years and what is happening to them now.
 - ► They can withstand very cold temperatures.
 - **>** Dutch elm disease is spreading among them and killing them.

- 6. Explain where North Dakota's upland deciduous forests are located.
 - Turtle Mountains, Devils Lake Hills, Pembina Gorge, and Killdeer Mountains
- 7. Tell what aspen is sometimes called and explain why.
 - quaking aspen or trembling aspen
 - ▶ Its leaves quake, or tremble, in the slightest breeze.
- 8. Explain why aspen trees replaced the original bur oak trees in the Turtle Mountains.
 - A forest fire burned the bur oak trees; then fast-growing aspen shaded the slow-growing bur oak, which does not grow well in shade. Aspens became dominant.
- 9. Explain how limber pines probably got started in North Dakota.
 - American Indians brought limber pine seeds from the Black Hills of South Dakota.
- 10. What is a windbreak?
 - ▶ a fence of trees designed to break the force of the wind
- 11. What and where are community forests?
 - Trees that have been planted in towns and cities in yards, on boulevards, and in parks.
- 12. What do city foresters do, and why were forestry programs begun in many cities?
 - help manage community forests; begun when Dutch elm disease began destroying many trees

13. Explain the difference between a tree and a shrub.

➤ A tree is taller and has one large, woody stem called a trunk; a shrub is shorter (usually less than 15 feet) and smaller and has several smaller woody stems.

14. Name and describe some woodland shrubs.

- juneberry—tall shrub that needs adequate moisture to produce fruit; green berries turn red and then purple
- chokecherry—has white flowers and produces small, bitter, purple berries; state fruit
- buffaloberry— tall, thorny shrub; forms thickets; has berries that birds eat
- ▶ wild plum—has yellow and red fruit containing a pit

15. Name and describe the three native vines that grow in North Dakota.

- ▶ riverbank grape (wild grape)—has clusters of purple berries
- bittersweet—has thick vines that climb high and have bright orange flowers
- Virginia creeper (woodbine)—grows dense masses of large leaves that turn red in fall

16. Explain the difference between flowering and non-flowering plants.

Flowering plants have roots, stems, and leaves; non-flowering plants do not.

Woodlands Wildlife Discussion Questions

- 1. Describe the moose.
 - largest member of deer family; bulls have antlers; most live in aspen forests of Turtle Mountains
- 2. Explain why harvesting white-tailed deer is important.
 - prevents overpopulation, which can lead to starvation or weakness leading to disease and death
- 3. Explain why black bears almost disappeared from North Dakota.
 - because of unregulated hunting, human development, and loss of habitat
- 4. What happens to the coat of the snowshoe hare when winter arrives?
 - ▶ The brown coat is replaced with a white coat.
- 5. Explain what happens to the quills of porcupettes.
 - They have soft quills when they are born, but the quills harden after they have been exposed to air for about an hour.
- 6. Name and describe three species of tree squirrels.
 - fox squirrel—about 20 inches long, weighs about 1½ pounds; very bushy tail that makes up about half the length of the squirrel
 - gray squirrel—slightly smaller than the fox squirrel; often uses old woodpecker holes or natural cavities as its den; gathers and hides nuts to eat later
 - red squirrel—smallest North Dakota tree squirrel; about 13 inches long, including tail; stores large quantities of seeds
- 7. Explain what many North Dakota bats do during the winter.
 - migrate to the Black Hills to hibernate in caves

- 8. Describe echolocation.
 - A bat locates objects by sending out sounds that bounce off the objects and back to the bat's ears.
- 9. Explain how gray tree frogs can climb and cling to smooth branches.
 - ► They have large toe pads that are sticky.
- 10. How can an overpopulation of white-tailed deer threaten the ruffed grouse population?
 - White-tailed deer eat the brushy cover that ruffed grouse need to survive.
- 11. Describe the wood duck.
 - dabbling duck that is a perching duck; spends time perched on tree branches; strong feet and large, gripping claws; nests in tree cavities
- 12. Why is the downy woodpecker one of the most abundant woodpeckers in the state?
 - ► It can live wherever trees are present.
- 13. Name and give facts about some woodland songbirds.
 - mountain bluebird and eastern bluebird—members of thrush family; build nests in tree cavities
 - black-capped chickadee—does not migrate; attracted to urban bird feeders
 - white-breasted nuthatch—hops headfirst down trees; has back toe claws about twice the length of the front toe claws; excellent tree climber; cracks seeds and nuts open with long, sharp bill
 - tree swallow—small bird with a tiny bill; catches insects in the air; lines its cavity nest with feathers of other birds
 - cedar waxwing—has a pointed crest on its head and a black mask around the eyes; red wing tips look like wax
- 14. What are raptors and how do they help maintain the balance of nature?
 - birds of prey; control the population of rodents

The Importance of Woodlands Discussion Questions

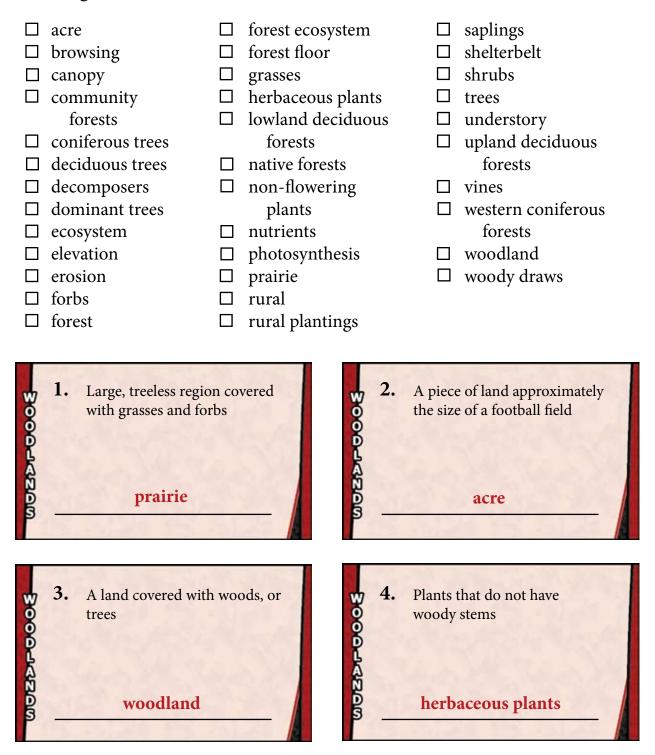
- 1. Why have trees been called the "Lungs of the Earth"?
 - ► They absorb carbon dioxide and produce oxygen.
- 2. Explain how trees filter the air we breathe.
 - They remove dust and other particles and absorb pollutants from the air.
- 3. Explain how the cost of heating and cooling homes is lowered by trees.
 - ▶ Trees provide shelter from winds and shade from hot sun.
- 4. Explain why woodlands are even more valuable in North Dakota than they are in many other states.
 - North Dakota has so few woodlands, and the rarer something is, the more valuable it is.
- 5. Explain why it is important to harvest over-mature trees.
 - **>** Stem decay and root rot take place in over-mature trees.
- 6. Explain how some butterflies are affected by Dutch elm disease.
 - Larvae of various butterflies feed on the leaves of American elm trees. When the trees are gone, their food source is gone.

- 7. Explain how bio-accumulation affects raptors and other wildlife high on the food chain.
 - So much chemical accumulates in the bodies of the prey that it can kill raptors and other predators.

8. Name and give facts about North Dakota's state forests.

- Turtle Mountain State Forest—extends from the Turtle Mountains to the Canadian border; contains two recreation areas
- Mouse River State Forest—259 acres in two land parcels; near Towner State Nursery
- ► Tetrault Wood State Forest—432 acres in Pembina Gorge
- Sheyenne State Forest—509 acres in Sheyenne River Valley; contains the only real waterfall in the state
- Homen State Forest—east of Lake Metigoshe in the Turtle Mountains

Match each definition with a word from the list. These boxes may be used as game cards or for other methods of review.



5. 6. An area that contains Trees and other 3000-JAZ00 MUZIN-000 organisms (living things) vegetation, wildlife, and interacting with one another non-living things such as soil and water and with their non-living environment ecosystem forest ecosystem 7. The process of a green plant 8. The tallest and largest **MUENPROOE MUZINFOOO** using energy from the sun, trees in a forest along with materials from soil, water, and air, to make its own food photosynthesis dominant trees **10.** Layer of vegetation below 9. Roof of the forest; formed BOOD-LARDIN **BOOD-Telebu** by crowns of dominant the canopy and medium-sized trees understory canopy 11. Thin, young trees 12. Ground-level of a forest; BOOD-LAIZOW BOOD-LARDO made up of fallen leaves, branches, dead trees, and other plant litter saplings forest floor

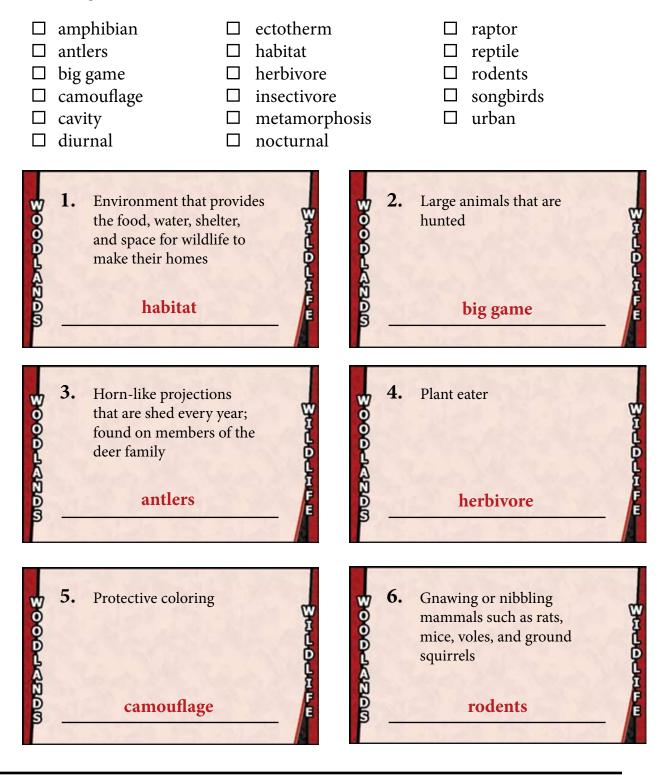




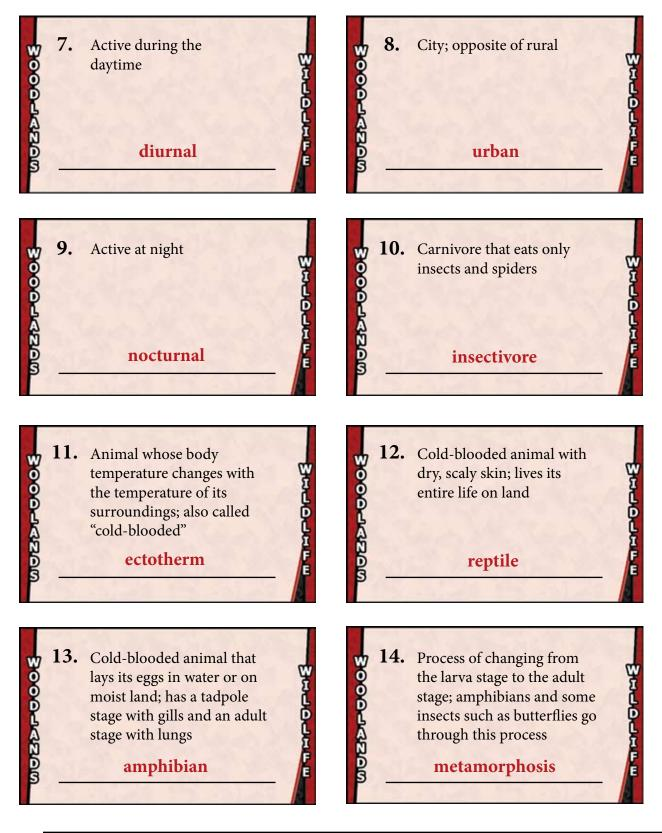


Woodlands Wildlife Vocabulary and Definitions

Match each definition with a word from the list. These boxes may be used as game cards or for other methods of review.



Woodlands Wildlife Vocabulary and Definitions

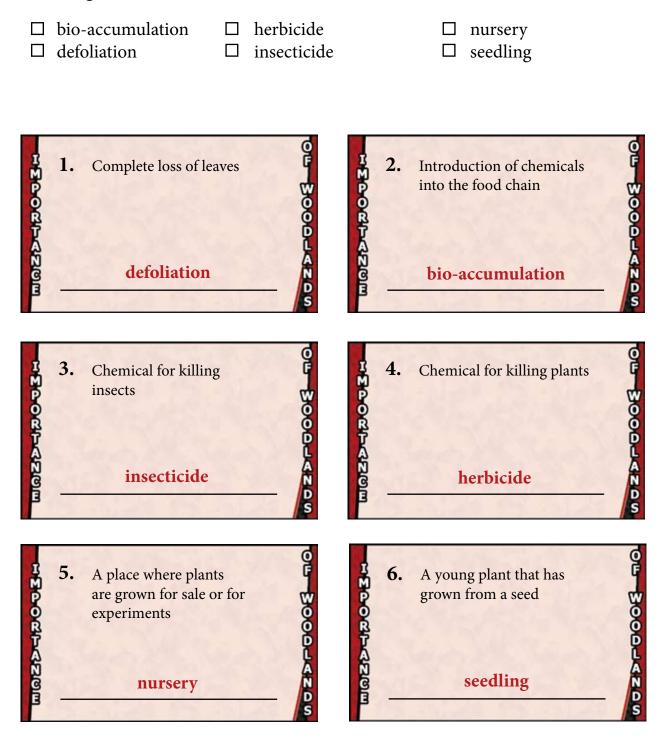


Woodlands Wildlife Vocabulary and Definitions

15. Open space in a dead or **16.** Small, perching birds that BOOD-LAZOM **BOOD-IGEOW** Sandonama. dying tree where wildlife sing a variety of different 3210125 raise their young songs cavity songbirds **17.** Bird of prey; predator bird **BOOD-ICIED** SH-D-HE raptor

The Importance of Woodlands Vocabulary and Definitions

Match each definition with a word from the list. These boxes may be used as game cards or for other methods of review.



Woodlands Magic Square Vocabulary

Select the best answer for each of the Woodlands terms from the numbered definitions (on page D2). Place the number in the proper space in the Magic Square Box below. If the total of the numbers is the same across and down, you have found the magic number!

- A. dominant trees
- B. canopy
- C. understory
- D. coniferous treesE. deciduous trees

F. shelterbelts

- G. browsing
- H. defoliation
- I. bio-accumulation

E <u>10</u>	I <u>8</u>	D <u>6</u>
F _2	B	A <u>13</u>
H <u>12</u>	C	G <u>5</u>

Magic Number = 24



Riparian Areas Answers

Comprehension/Critical Thinking

This Answer Key includes answers to the Comprehension and Critical Thinking activities located throughout the *Riparian Areas* Student Text.

To locate answers for the Comprehension and Critical Thinking activities from the *Riparian Areas* Student Text, refer to the footer. The information in the footer will align with the page in the *Riparian Areas* Student Text. For example, the answers for the Comprehension and Critical Thinking activity on page 6 of the *Riparian Areas* Student Text will be indicated as follows:

HABITATS OF NORTH DAKOTA—RIPARIAN AREAS Copyright © 2008 by the North Dakota Center for Distance Education

Student Text Page

Discussion, Vocabulary, and Magic Square

The answers for the discussion, vocabulary, and magic square activities found in this **Teacher Resource Guide** follow the Comprehension and Critical Thinking activity answers.

To locate the answers for activity B1, for example, simply refer to the footer in the Answer Key. Answers for B1 will be indicated as B1.

HABITATS OF NORTH DAKOTA-RIPARIAN AREAS

6

- 1. Where did the word "riparian" come from? Latin word meaning "bank of a river"
- 2. How is the earth always being supplied with fresh water? through the water cycle
- 3. Where is the Great Divide located? What two oceans does it divide? at the crest of the Rocky Mountains; Atlantic and Pacific Oceans
- 4. Which continental divide runs through North Dakota? What two oceans does it divide? Northern Divide; Atlantic and Arctic Oceans
- 5. What drains river basins?

river systems

6. What is at the extreme lowest point of a river basin? What is the final destination of all river systems?

an ocean; an ocean

7. Name the three river systems of North Dakota. the Missouri River with its tributaries; the Red River with its tributaries; the Mouse, or Souris, River with its tributaries

Critical Thinking

1. Someone standing on the Great Divide would see a very different view from what someone standing on the Northern Divide would see. Explain.

From the Great Divide, one would see mountains in every direction. From the Northern Divide, one would see a fairly level-looking plain in every direction.

2. Pretend you get into a boat on either the James or the Sheyenne River, but you don't know whether it is the James or the Sheyenne. Pretend you float in that boat all the way to the ocean. When you get to the ocean, you know which river you started out on. How do you know?

If the weather is warm, you would know you are in the Gulf of Mexico, so you know you started on the James River. If the weather is cold, you would know you are in Hudson Bay, so you know you started on the Sheyenne River.

- 1. What is the largest river in North Dakota and the longest river in the United States? <u>Missouri River</u>
- 2. How was the natural flow of the Missouri River through North Dakota changed in the 1950s? Name the one in North Dakota. by the building of two dams; Garrison Dam
- 3. Where does the Missouri River flow after it leaves North Dakota? What river does it join? Where? South Dakota, Nebraska, Iowa, Missouri; Mississippi River; St. Louis, Missouri
- 4. Where is the source of the James River? Into what river does it empty? In what state? Wells County; Missouri River; South Dakota
- 5. What is the second-largest river system in North Dakota? Where are its headwaters? In which direction does it flow? What two states does this river separate? Red River; Wahpeton; north; North Dakota and Minnesota
- 6. What is the largest tributary of the Red River and the longest tributary in North Dakota? Sheyenne River
- 7. Which river begins and ends in Canada but loops into North Dakota? What is another name for this river? Souris River; Mouse River
- 8. What types of vegetation generally make up riparian zones in North Dakota?

trees, shrubs, grasses, forbs

14

- 9. What makes up a forest ecosystem? trees and other vegetation, wildlife, and non-living things such as soil and water
- 10. Which tree species usually grows closest to the edge of a river? willow
- 11. What is the dominant tree of western North Dakota riparian forests?
- 12. What makes up the understory of a forest? smaller trees, shrubs, vines, grasses, forbs, non-flowering plants
- 13. What do decomposers put back into the soil? nutrients
- 14. Where are sandbars found? in some rivers

Critical Thinking

1. Through which states on the Missouri River did Lewis and Clark travel before they reached North Dakota? Why was traveling to North Dakota much harder than the return trip home from North Dakota?

> They traveled through Missouri, Iowa, Nebraska, and South Dakota. They were traveling against the current to reach North Dakota and with the current on the return trip.

2. Why do coniferous trees make better Christmas trees than deciduous trees?

Coniferous trees stay green all year; deciduous trees would not have any leaves at Christmas time.

- 1. How many species of fish are found in North Dakota waters? nearly 100
- 2. Which fish family got its name from the sound the fish make by moving muscles against a swim bladder? drum
- 3. How does the outside covering of catfish differ from other fish? Catfish have smooth skin rather than scales.
- 4. Which fish existed before the time of the dinosaurs? Where in the state is it found? Where is the only place in the state where anglers may fish for this species? What is unusual about its skeleton?

paddlefish; the Missouri River, the Yellowstone River, Lake Sakakawea; the confluence of the Yellowstone and Missouri Rivers; skeleton is cartilage rather than bone

- 5. Which North Dakota fish is on the endangered species list? pallid sturgeon
- 6. What is the largest family of fish in North Dakota? minnow family
- 7. What is a species called that is sensitive to environmental changes and may provide clues to the health of a system? indicator species

Critical Thinking

1. If someone asked you to identify whether a fish was a pike, a perch, or a sunfish, what feature would you look at, and how would you determine the family by this feature?

dorsal fin; pike have one dorsal fin, perch have two separate dorsal fins, and sunfish have two connected dorsal fins

- 1. What do mussels eat? How do they obtain it? plankton; their system filters it out of the water by a pumping action
- 2. What is the average lifespan of a mussel? How is the age determined?

20 to 50 years; by growth rings

3. Why is it illegal to collect or harvest mussels in North Dakota today?

They were being overharvested.

- 4. Why are aquatic insects so important? They serve as major food sources for wildlife.
- 5. Name two predator insects. They help control the population of what insect pest? dragonfly and damselfly; mosquito
- 6. What is the most common frog in North Dakota? northern leopard frog
- 7. Which salamander spends its entire life underwater? mudpuppy
- 8. Which unusual turtle is found in the Missouri River system? What is the most common turtle in the United States? smooth softshell turtle; western painted turtle

Critical Thinking

1. Do you think the most common mussel in North Dakota has a fitting name? Explain.

Probably not because the most common mussel is the floater, and it does not float.

- 1. Why did the populations of many furbearing animals decline so much in the 1800s? overharvesting
- 2. What two adaptations does the beaver have for swimming? webbed feet and a flat tail used as a rudder
- 3. How can beavers change the landscape? by building dams across rivers
- 4. Where are the entrances to the lodges of beavers and muskrats? underwater
- 5. What is a primary prey of the mink? muskrats
- 6. How does a river otter keep water out of its nose and ears? How are adult river otters different from most adult animals? It can close its nose and ears to keep them dry. They play.
- 7. Which mammal has a fur mask and rings around its tail? raccoon
- 8. What two adaptations for water do waterfowl have? webbed feet and water-repellent feathers
- 9. Where does the piping plover nest and raise its young? on sandbars or gravelly beaches
- 10. How are terns different from gulls? Terns are smaller and have forked tails.

- 11. What is the largest gamebird in North Dakota? wild turkey
- 12. How do raptors help maintain the balance of nature? help control the population of rodents
- 13. What enables eagles and turkey vultures to soar long distances? long wingspans
- 14. Which bird is called the "alarm of the forest"? Why? blue jay; screams loudly at intruders in the woods

Critical Thinking

1. Which mammal would you most enjoy observing in its natural habitat? Explain.

Answers will vary.

2. In a few North Dakota cities, wild turkeys are gaining in population and becoming a nuisance. How would you advise the city council to deal with this problem?

Answers will vary.

- 1. Why have riparian areas been called "streams of life"? They are among the most productive ecosystems in the world.
- 2. Name some important functions of riparian areas. provide wildlife habitat, purify water, renew oxygen, filter the air, provide shade, reduce flood danger, provide recreational opportunities
- 3. What has resulted in the significant decline of wildlife over the past century? habitat destruction
- 4. Which two large dams on the Missouri River destroyed thousands of acres of riparian habitat in North Dakota? Garrison Dam and Oahe Dam
- 5. How can pets be a threat to wildlife? Dogs can chase wild animals, and cats can eat birds.
- 6. Which aquatic nuisance species has crowded out native mussels, plugged pipelines, attached to boats, and caused injury to people?

zebra mussel

- 7. Why do poachers steal paddlefish eggs? They are valuable as caviar.
- 8. What are some consequences that can occur when riparian wildlife and habitats are misused or destroyed? flooding, pollution, poorer water quality, a decrease in wildlife populations, and interference with recreational activities

- 9. What are some conservation goals for riparian areas? maintaining good water quality, preserving stream banks and vegetation, enhancing wildlife habitat, and maintaining or increasing wildlife populations
- 10. How can homeowners in riparian areas help preserve wildlife habitat?

eliminate the use of chemicals, keep lawns in a more natural state, plant native plants, remove non-native plants, keep dead trees, maintain the understory

- 11. Who can participate in protecting and managing riparian areas? everyone
- 12. Where is much of the state forest land of North Dakota located? in riparian areas
- 13. What is the key to saving wildlife? protecting their habitats

64

Critical Thinking

1. What can you, as an individual, do to help save riparian areas? Answers will vary.

Riparian Areas Discussion Questions

- 1. Explain the water cycle.
 - Energy from the sun heats water on the earth; the water evaporates into water vapor; it mixes with cool air and forms droplets of water; then the water falls back to the earth as precipitation.

2. Explain how watersheds work.

- The land sheds the water, which then runs downhill to the lowest point.
- 3. Explain differences between the Great Divide and the Northern Divide.
 - Great Divide—east-west divide; at crest of Rocky Mountains; separates waters that flow to the Pacific Ocean from those that flow to the Atlantic Ocean
 - Northern Divide—north-south divide; runs through North Dakota; separates waters that flow to the Arctic Ocean from those that flow to the Atlantic Ocean
- 4. Explain why the final destination of all river systems is an ocean.
 - ► Oceans are at the extreme lowest points of river basins.
- 5. Describe Lake Sakakawea.
 - almost 200 miles long; 1 to 14 miles wide; 70 to 175 feet deep in the main part; 1,500-mile-long shoreline
- 6. Describe the path taken by the Missouri River from its source to its final destination.
 - headwaters in Rocky Mountains in Montana; flows east to North Dakota; flows south-eastward through South Dakota, Nebraska, Iowa, and Missouri; joins the Mississippi River at St. Louis, Missouri, which flows into the Gulf of Mexico

- 7. Describe the path taken by the James River from its source to its confluence with the Missouri River.
 - source is in Wells County; flows east to New Rockford, south to Jamestown, through the Jamestown Reservoir, south into South Dakota; empties into Missouri River near Yankton, South Dakota
- 8. Describe the path taken by the Red River from its source to its final destination.
 - headwaters are at Wahpeton; flows northward separating North Dakota from Minnesota; flows into Manitoba; empties into Lake Winnipeg; waters of Lake Winnipeg are carried by Nelson River to Hudson Bay, which is part of Arctic Ocean
- 9. Explain differences in riparian zone widths.
 - Along a small creek, the riparian zone might be only 5 to 10 feet on each side of the channel; a large river might have a riparian zone of several hundred feet on each side.
- 10. Explain the difference between deciduous and coniferous trees.
 - Deciduous trees lose their leaves each fall; they have larger, wider leaves, more branches, and rounder crowns than coniferous trees.
 - Coniferous trees stay green all year; they have narrow, sharp needles instead of leaves.

11. Describe the layers of a forest.

- The canopy is the roof of the forest formed by the crowns of the trees.
- ➤ The understory is the layer of vegetation below the canopy; it consists of smaller trees, shrubs, and saplings.
- The forest floor is the home of small animals, insects, and decomposers.

Riparian Areas Wildlife Discussion Questions

- 1. Explain how to tell the difference between the pike family and the perch family of fish.
 - The pike family has one dorsal fin; the perch family has two separated dorsal fins.
- 2. Explain why Lake Sakakawea is good habitat for walleye.
 - ▶ Walleye are adapted for hunting in dark, deep water.
- 3. Describe the dorsal fins of sunfish.
 - Sunfish have two dorsal fins connected to each other, the first is spiny.
- 4. Describe channel catfish.
 - This fish is slow-growing but may live 20 years or more; it can weigh more than 30 pounds and prefers large rivers such as the Red and Missouri Rivers.
- 5. Describe the paddlefish.
 - ► It has a very long and flattened snout and may reach 7 feet in length and weigh over 100 pounds. Its skeleton is composed of cartilage instead of bone.
- 6. Explain a fish hatchery and its purpose.
 - It is a place where fish eggs are fertilized and hatched. Its purpose is to release fish to stock rivers or lakes.

7. Describe minnows.

Minnows are the largest family of fish in North Dakota; they have one dorsal fin; they serve as a food source for gamefish, birds, and other wildlife; some are species used as bait.

8. Explain why carp is a nuisance fish.

It multiplies rapidly and competes with other species for space; it tears up aquatic vegetation and muddles the water.

9. Describe mussels.

Mussels are shellfish with two hard, outer shells that protect their soft, inner parts; they have no eyes or mouth, cannot swim or walk and use gills to obtain food and oxygen.

10. Describe how aquatic insects are helpful.

They serve as a food source for wildlife; some help keep waters clean and clear; some eat harmful insects such as mosquitoes.

11. Name and describe some amphibians of North Dakota.

- northern leopard frog—powerful legs that enable it to swim fast and jump in 6-foot leaps
- western chorus frog—only about 1 inch long
- mudpuppy—large salamander that spends its entire life underwater

12. Name and describe riparian turtles of North Dakota.

- smooth softshell turtle—nearly round, soft shell covered with a leathery type of skin
- snapping turtle—average 8 to 30 inches long; weighs up to 65 pounds; ambush prey; strong jaws and beak-like mouth can crush a finger or branch
- western painted turtle—named for its brightly colored body and shell

13. Describe the beaver.

 has thick, beautiful fur; can weigh 60 pounds; back feet are webbed; large tail is flat; uses tail as rudder when swimming and slaps it on the water as a sound of alarm; gnaws down trees and builds dams

14. Explain how river otters play.

They play tag and catch; they slide down riverbanks and on the snow.

15. Describe the masked shrew.

resembles mouse but is not a rodent; has a sharp-pointed snout, tiny eyes, and a long tail; heartbeats about 800 times per minute; eats its own weight or more in insects every day

16. Describe the drumming of ruffed grouse.

Males stand on a log and fan their wings to make a drumming sound that can carry up to one-fourth mile. The sound attracts females and defends territory.

17. What are raptors and how do they help maintain the balance of nature?

▶ Raptors are birds of prey; they control the population of rodents.

18. Describe the nest of the bald eagle.

built high in a tree; has a foundation of sticks; lined with mosses, grasses, feathers, and other soft materials; can be 7 to 8 feet across, 12 feet deep, and weigh hundreds of pounds

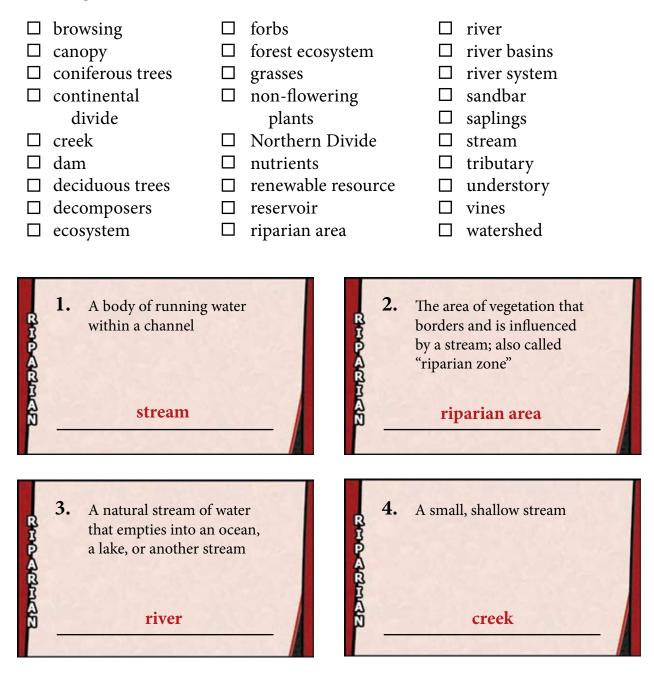
19. Explain how turkey vultures feed their young.

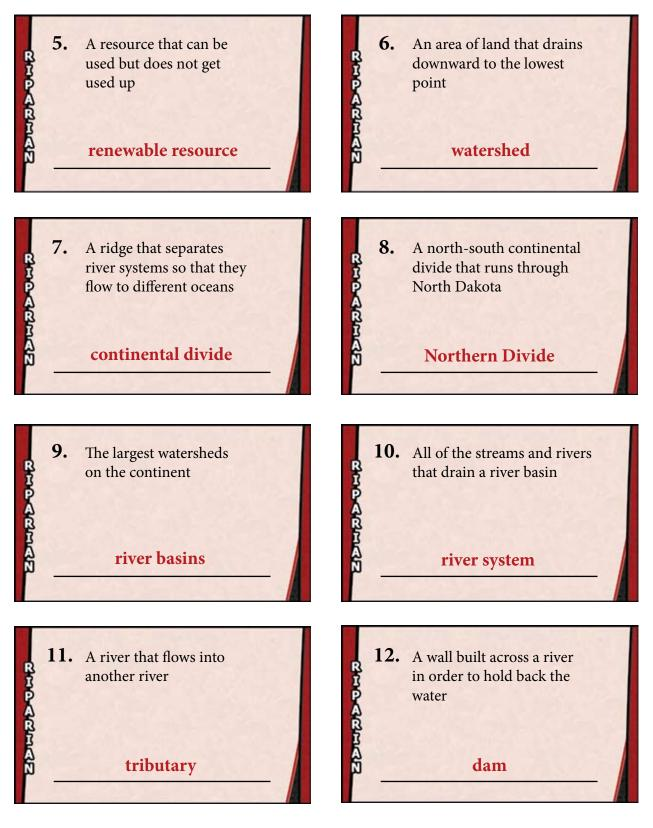
► They regurgitate food they have swallowed.

The Importance of Riparian Areas Discussion Questions

- 1. Explain how riparian forests are important in the oxygen cycle.
 - People breathe in oxygen and breathe out carbon dioxide; trees and other green plants absorb carbon dioxide and produce oxygen.
- 2. Explain why trees are important on riverbanks.
 - Fallen leaves are the base of the food chain for aquatic organisms; shade helps keep the water from becoming too warm for fish and other aquatic life; trees support riverbanks.
- 3. Explain how Dutch elm disease is spread and what it has done in North Dakota.
 - It is spread from tree to tree by the elm bark beetle and has caused significant damage in riparian forests of the Red River, Sheyenne River, and James River Valleys.
- 4. Explain what happens when eggs of pallid sturgeon and paddlefish are overharvested for caviar.
 - Not enough young will hatch to maintain the population of the fish.
- 5. Explain how personal watercraft and motorboats may be harmful to wildlife.
 - pollution from gas and oil; loud motor noise; boat wakes can cause bank erosion and disturb floating bird nests
- 6. Describe the North Dakota Wildlife Action Plan.
 - state program for the purpose of conserving fish and other wildlife and their habitats; focuses on 100 species in need of conservation; designed to help prevent wildlife from becoming endangered

Match each definition with a word from the list. These boxes may be used as game cards or for other methods of review.









Match each definition with a word from the list. These boxes may be used as game cards or for other methods of review.

- \Box anglers
- \Box dorsal fin
- \Box aquatic insects \Box aquatic nuisance
- species
- \Box barbels
- \Box camouflage
- \Box carnivores
- □ carrion
- \Box cavity

BHDABHAE

 \Box crustaceans

- ectotherm
- □ Endangered Species Act

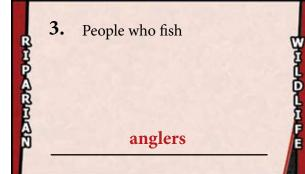
SHUDUHE

- □ exoskeleton
- \Box fish hatchery
- □ freshwater
- □ furbearer
- □ gamefish
- □ habitat

- □ herbivore
- insectivore
- □ mussels
- □ omnivore
- □ plankton
- □ raptor
- \Box rodents
- \Box swim bladder
- \Box upland game birds
- □ waterfowl

1. Environment that provides the food, water, shelter, and space for wildlife to make their homes

habitat





dorsal fin

HABITATS OF NORTH DAKOTA-RIPARIAN AREAS



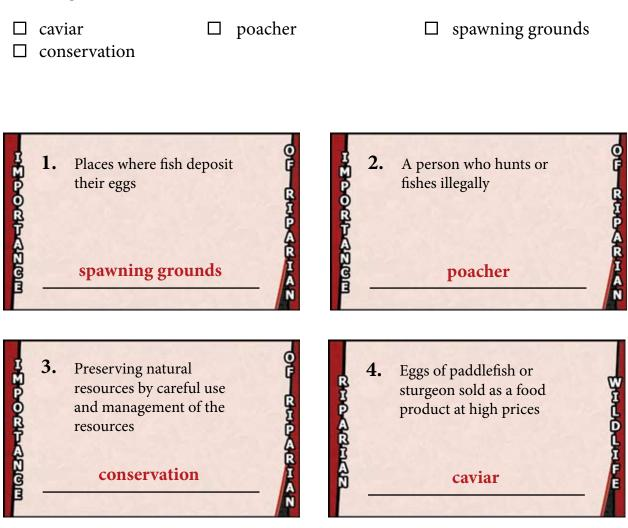


HABITATS OF NORTH DAKOTA-RIPARIAN AREAS



The Importance of Riparian Areas Vocabulary and Definitions

Match each definition with a word from the list. These boxes may be used as game cards or for other methods of review.



Riparian Areas Magic Square Vocabulary

Select the best answer for each of the Riparian Area terms from the numbered definitions (on page D2). Place the number in the proper space in the Magic Square Box below. If the total of the numbers are the same across and down, you have found the magic number!

- A. aquatic nuisance species
- D. ectotherm
- G. river system

B. cavity

- E. poacherF. riparian area
- H. swim bladder I. watershed

С.	continental divide
----	--------------------

E	I <u>7</u>	D <u>5</u>
F <u>1</u>	B <u>8</u>	A <u>12</u>
H <u>11</u>	C <u>6</u>	G <u>4</u>

Magic Number = _____